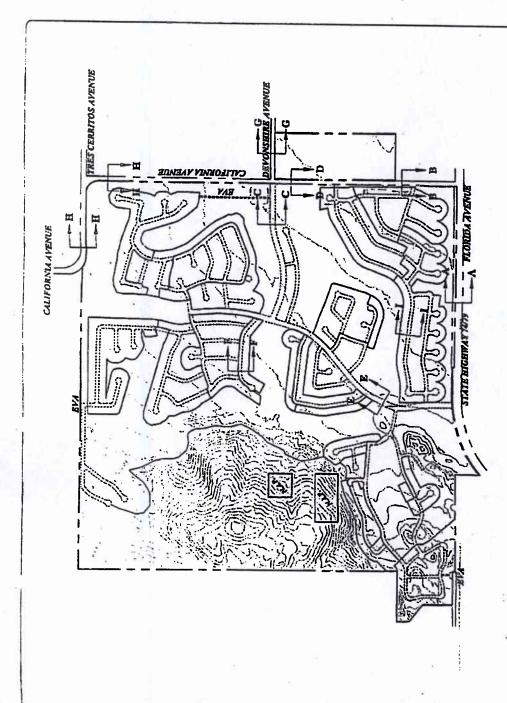


### Attachment 4



Heartland Village Specific Plan Hemet, California

Circulation Plan	State Highway 7479 Florida Ávenue	California Avenue (North of State Highway 74/79)	Residential Private Collector Street	California Avenue (South of Devonshire Avenue)	Residential Private Collector Street	Private Local Street	Devonshire Avenue	California Avenue (East- West Portion North of Site and Portion North of Devonahire Ave.)	Public Residential Street	Emergency Vehicle Access	I Leaflest Officerity  Leaflest Officerity  HHARITAND Land Struction  Exhibit No. 12
	γ-γ	8-8	Ç	0-0	3-3	F.F	ပ္	H-H	I	EVA	

### **Attachment 5**

### CONDITIONS OF APPROVAL VTM 28286 - HEARTLAND

- 37. The mitigation programs contained in the adopted Heartland Village Specific Plan EIR Mitigation Monitoring Program and the entitles responsible for their implementation, shall be binding upon this subdivision.
- 38. Restricted access shall be applied to any residential lots fronting upon the "loop street." Access to residential lots shall only occur through the internal residential streets.
- 39. Prior to, or concurrently with the Final Map(s) for the development area nearest the Reinhardt Canyon residents, a secondary emergency access for Reinhardt Canyon residents shall be provided through a minimum 32-foot wide improved street. The street shall dead-end at the northerly property line and align with Lot B of Tentative Map. No. 26973 for the purposes of providing emergency access for residents in Reinhardt Canyon.
- 40. Prior to the recordation of any, Final Map Avigation Easements; in a form and content approved by the Planning Diseasor and City Altorney, covering all lots, shall be recorded and granted to the City of Hemet. The granting of Avigation Easements shall be noted on the Final Map. Said Easements shall be from 150-feet above the runway ground level.
- 41. Prior to the submittal of the revised Vesting Tentative Tract Map, the developer shall resolve the non-compliance with the adopted Specific Plan either through revising the Vesting Tentative Tract Map to comply, or through an amendment to the Specific Plan.
- 42. Within 75 calendar days of the approval of this Vesting Tentative Tract Map, the developer shall submit five blue line prints of the revised Vesting Tentative Tract Map, incorporating all of the map changes required by these conditions of approval.

For compilance with the following conditions please contact the PUBLIC WORKS AND ENGINEERING Departments:

#### Street Improvements

43. Florida Avenue Improvements prior to issuance of Building Permits for Phase I (surely will be accepted in-lieu of Improvements):

### **Attachment 6**

 The proposed tentative tract map is consistent with the General Plan.

The subject property is designated Specific Plan on the Hernet General Plan Land Use Map. A Specific Plan has been approved for the site. The type of land use proposed, the type and style of the circulation and drainage systems, the location of the recreation and open space areas are consistent with the adopted Specific Plan. Therefore, the proposed vesting tentative map is in compliance with the adopted Heartland Village Specific Plan, as amended.

B. The proposed tentative tract map is consistent with all zoning standards.

The proposed location and type of improvements proposed are consistent with the adopted Hemet General Plan and Heartland Village Specific Plan, as amended. This includes the dedication and improvement of adjoining master planned roadways, the required setback and buffering from the property north of the site, secondary emergency access for Reinhardt Canyon residents, and the retention of open space. The minimum lot width and depth requirements of the tentative tract map meets the requirements of the zone.

C. The site is physically suitable for the proposed density.

Approximately two-thirds of the site is flat and suitable for development. The proposed development will exist primarily within this flatter portion of the site, although a small portion of the development will be located around the edge, or toe, of the steeper hillside areas. Access to the site is currently available from Florida, California, and Tres Cerritos Avenues

D. The design of the subdivision or the proposed improvements are not likely to cause substantial environmental damage or substantially and avoidably injure fish or wildlife or their habitat.

The Specific Plan Amendment adopted by the City of Hemet in January 1996, was accomplished with a full EIR. In order to approve an amendment of this magnitude, the applicant has paid for a consultant to prepare an addendum to the EIR. The addendum examines the effects on traffic, blology, and air quality. The Addendum found that "the revised project would not result in any substantial increase in the extent or severity of impacts, nor would additional mitigation measures be required."

E. The design of the subdivision or type of improvements are not likely to cause serious public health problems, nor will there be any conflicts with easements, acquired by the public at large, for access through, or use of property within the proposed subdivision.

### Attachment 7

The state of the s THE CLIF OF NORTH, GRANT OF SHICKSINE, STATE OF CALLIDORNA, TO AND INCOME. COST CTERTO m In Camera # 821-HOUSE SLATE THE I AN A LIDEOUS LASS SAFCTOR IN A CASE OF A SAFCTOR IN 1 SECTION OF A SCHOOL IN IN SECTION OF A SCHOOL OF A S TAX COLLECTOR'S CERTIFICATE The man of the Party and Control and CITY ENGINEER'S STATEMEN CITY ACCEPTANCE, STATESFALL Crimin Jak 3, 100 LA 105 And Marin Constant Separate B. 444 my Date to your Bour TRACT NO. 28286-10 A R O FO DE DES SONS, CONTRACTOR DE L'ANDESCENDO DE L'ANDESCEN Sidelius Originas and sens was CHARLES DESCRIPTION AS A DOT Canada Constanting THE REST OF THE PARTY OF THE PA COMPANY AND A SECOND PROPERTY OF THE COMPANY OF THE CONTRACTOR OF THE RESIDENCE OF SECURE AL SOUTH On the second of **4**: NOTARY ACCROMENDED BY Cathedra L. Aberto TAX BOND CERTIFICATE Mary of suckness of the House Mayor N. GOOT FAIR THAT A M. GROOD OF THE LAND STATE THE TANKETS FOR FOOT THE CONTRACT OF MENTAL TO THE CONTRACT TO THE TANKETS FOR THAT, IT SELD LAND THAT CONTRACT THE WINDOW THE SADMITION THAT AS DONE WHICH THE SECTION OF CONTRACT TO THE SADMITION THE PRINCE - WAS DEEDE MANIET, WHEN SITTING COURSE OF STREET, AND SITTING COURSE OF STREET, AND SITTING COURSE OF STREET, AND C. ONDER TOTAL LOSS TO TAMBA. ". TOLKING, TOTALISTS OF THEMES STATEMENT OF THE STATEMENT OF THE STATEMENT OF THE STATEMENT, OR THE STATEMENT OF THE STATEMENT, OR THE STATEMENT OF THE STATEMENT, OR THE STATEMENT OF THE STATEMENT : 1000 Edicat id palk idt. Codom in palk yrinty pende och host htiss of jata i dyng-6, "1", no "5" at deligend of dyn me. GROW LINETED LIABILITY COPPUT. GOOD A COOP FAIR LOT Y "Y" "Y" "Y" AND Y" SEEDLE SO LACEDER, MINDOME. NATIONAL OF DOMESTICS IN THE SEED OF THE PART ME INC. TO SEED OUT. OF AUSTRAL DATE SEED OF THE SE BENETICIARY.
PROSECULARY OF THE PROSECULARY OF T MDEFICIARY.

PAR FORCE, M. A MITTER, Devine AMERICAN, EDGVICLO, VACO 200 OF TAXABLE AMERICAN, AND AMERICAN AS, MAY AS ASTRONOMY AS, MAY SERVED.

OFFICIAL WINDOW. I SECON STATE THAT THE LECENCES COUNTY ON THIS WE' TO THE LEGICIAN LANGESTAND AND THE COUNTY COUNTY COUNTY COUNTY COUNTY COUNTY COUNTY COUNTY OF SECONDARY LANGESTEEN OF SECONDARY OF SECONDARY LANGESTEEN OF SECONDARY COUNTY OF SECONDARY COUNTY COUN MED THE JOHN S. LAFLEN You made PACTOR OF THE STATE AND DESCRIPTION OF THE PACTOR OF THE P THE CONTRACT PROPERTY. Cas the last had MANAGEMENT STATISHED COPTANCE STATESON thomasis F. Housell MAKE THE PARTY IN STATES OF ALCOHOLOGY 

是10.9年11年11年1

Application of the same

Ched a beneficier of all of Premais 1 and 1 of City of Computer of Computer (the left life Audentifier, One August 11, 2009 at March 18, 2004-077751, O' O'THEL, STONES, IN IN COPIES OF INCHANGE OF PRODUCE COMPUT. IN THE CITY OF HOUSING. STATE OF CALIFORNIA.

RACT NO. 28286-10 **TRACT** 

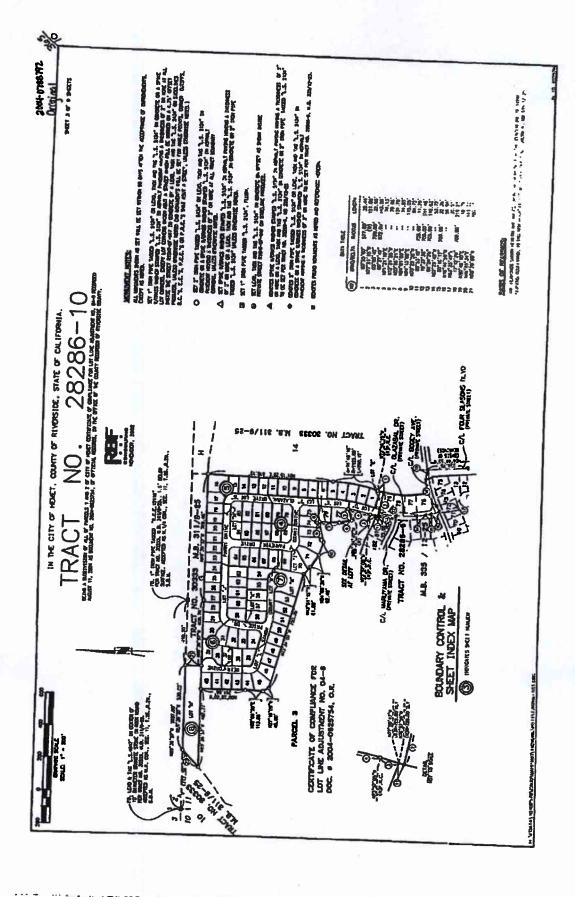
Name A. Darkel Comments of the Comments of the

# COMPLES COVER 3/20/206

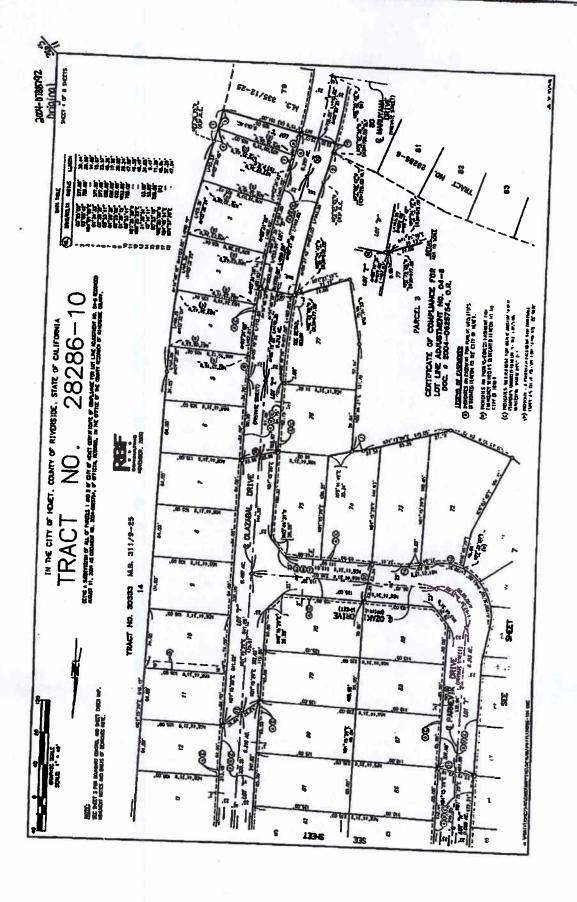
SIGNATURE CHISSIONS
NAME TO SE CONSISTE OF SECTION THE SACTOR
TO FILLETTE STRANGES AND ESTABLE

SOLLS\_PEPOSIT: 4 " so parson for a men an istembon or delinatione independent of the control of start of start of the control of start of

UTHER STREET, AND AND AND RESIDENT PROPERTY.



# 11 T

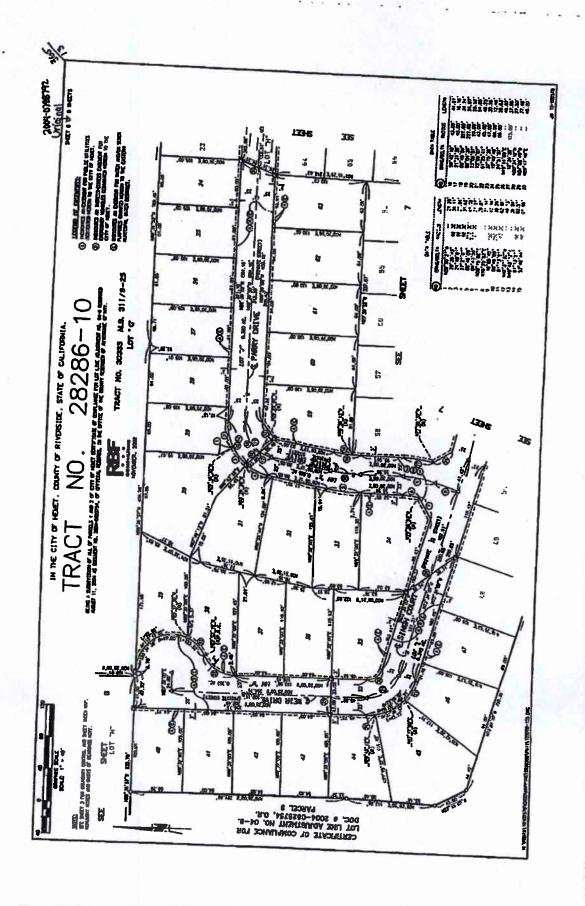


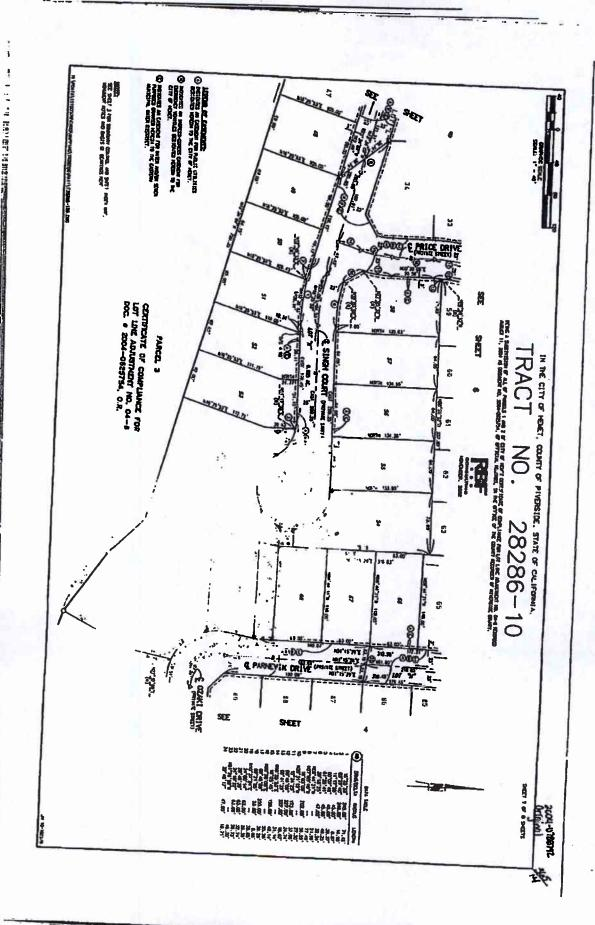
CARTINE SECTION OF THE SECTION OF TH

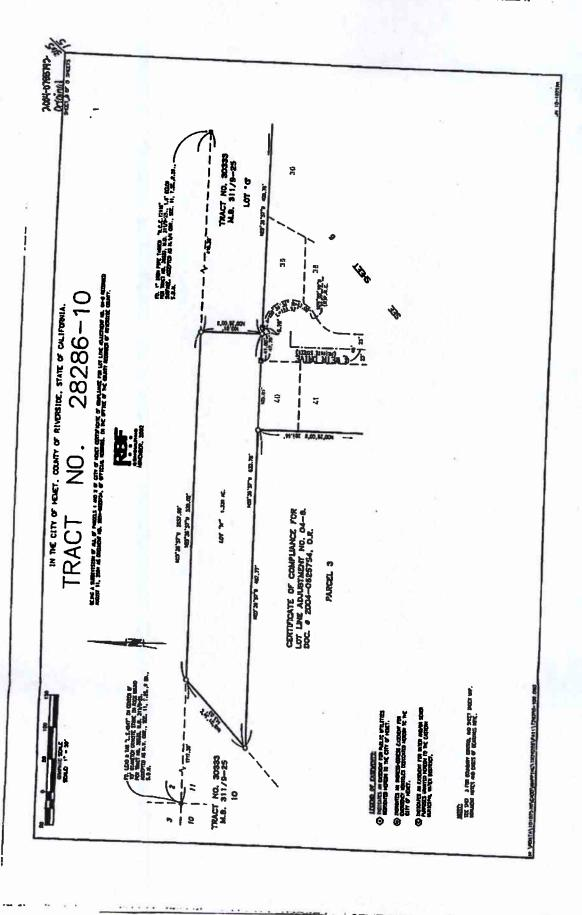
skie a menteen of el of freeze i fre i of city of cell city teles of central freeze in the california, of a central series of close california, en acceptance in the court of the close california in the central series of court california california in the central series of california california california in the central series of california TRACT NO. 30333 M.B. 311/9-25 IN THE CITY OF HOLET. COUNTY OF RIVERSIDE, STATE OF CALIFORNIA. SECT 28286-10 ACION.

AL Sect of the standard Chara, and sect of the correspondent sects are under the standard sect. LIBBRE OF PRODUCTS

(A) MAINTE HOUSE TO BE CHILD AND THE PRODUCTS OF THE CHILD AND THE PRODUCTS OF THE PRODUCT (D) PRODUCE AN INCREM-PRICES CARROW FOR DOMONEY VOCALES BESTONZO (OPTION TO THE CARPO OF ACCUSA. TRACT NO. 30233 M.B. 311/9-25 F 101 100 1 A C 120 44444









# City of Hemet

510 E FLORIDA AVE - HEMET, CALIFORNIA 92543 . (951)765-2360

**Public Works-Engineering** 

January 5, 2012

Mr. Mike Naggar, President
Mike Naggar & Associates, Inc.
445 S. "D" Street
Perris, CA 92570

Subject: Tract No. 28286-10 - Secondary Emergency Access Easement

Dear Mike:

This letter is in reference to our meeting of January 4, 2012, regarding the subject easement.

As I have mentioned to you, I have been exchanging correspondence and phone messages with the representative of the owner of Lot "N", of Tract 28286-10, affected by this easement. Today, I have received an e-mail message indicating that they are preparing the legal description and plat in order to dedicate the easement.

Once the City receives the executed Grant of Easement and corresponding exhibits, I will prepare a staff report for its acceptance at the next available City Council meeting.

If you have any questions, please do not hesitate to contact me at (951) 765-2362.

Sincerely,

Jorge Biagioni, P.E.

Engineering Director/City Engineer

cc: Deanna Elliano, Community Development Director Eric Vail, City Attorney

### Maze Stone Village, Inc.

#### 24515 California Ave. Hemet, California 92545-2284

Phone: 951/926-4742 Fax: 951/926-9750

September 21, 2011

Mike Naggar & Associates, Inc. 445 South D Street Perris CA 92570

Dear Mr. Naggar:

The Board of Directors held a meeting last night and we read your letter dated August 29, 2011 requesting a meeting.

The Board discussed the proposed development and decided that we did not want to take on any more issues at this time.

Sincerely,

Board of Directors Maze Stone Village, Inc.

Kathy Smigun

Treasurer



1615 Fairway Drive Beaumont, CA 92223 (951) 769-7598 Fax: (951) 769-7736

September 29, 2014

RIVERSIDE COUNTY PLANNING DEPARTMENT Attn: Bahelila Boothe P.O. Box 1409 RIVERSIDE, CA 92502-1409

Re: Plot Plan No. 25545

Dear Ms. Boothe:

I write on behalf of the 1,290 Property Owners of Solera Oak Valley Greens Association, an active-adult common interest development bordering the subject property to the south. The Association is opposed to the County's approval of Plot Plan 25545 for several reasons, which include but may not be limited to the following:

The subject property shares in common a portion of a cinderblock dividing wall with the Association's common area and is situated at a higher elevation, making the structures in question visible to many Solera residents.

The Association believes that the structures in question do not meet Riverside County setback requirements. Additionally, the metal patio cover is extremely large and the loud sounds from live bands and other music played at parties held at the subject property cause a disturbance and nuisance to neighboring Solera residents. At a minimum, a sound and light barrier should be required on the metal patio cover to minimize the sound and light intrusion into the Association's residential lots and common areas.

The 337 sq. ft. storage building on Mr. Ayala's property actually utilizes the common block dividing wall as the rear wall of the structure. The roofline of the structure overhangs the common block dividing wall by approximately 18" onto the Association's property. This is unacceptable to the Association. It is also unacceptable that this clear violation of the County's setback requirements would be approved by the County after the fact.

The fireplace structure appears to be either built in to the common block dividing wall or is within mere inches of it. The back of the structure is unfinished and constitutes a visual nuisance as well as violating setback requirements.

RIVERSIDE COUNTY PLANNING DIRECTOR

In Re: Plot Plan 25545

Page 2

The Property Owners of Solera Oak Valley Greens Association are bound not only by the City of Beaumont Building Department's permitting process, but also by the Covenants, Conditions and Restrictions of the Association. To approve the structures on Mr. Ayala's property after-the-fact would not support the idea of a property owner's requirement to obtain proper permits prior to commencement of work on a residential property, especially when the resulting "improvement" may constitute a nuisance to neighboring properties.

The Association urges the Riverside County Planning Director to consider the negative impact that approval of Plot Plan 25545 would have on the Association and its Property Owners, and therefore, not approve it.

Respectfully submitted,

SOLERA OAK VALLEY GREENS ASSOCIATION

Christine Rodgers CCAM, AMS

General Manager



#### Carolyn Syms Luna Director

## PLANNING DEPARTMENT

May 29, 2012

Mike Naggar & Associates Inc. 445 S. D Street Perris, CA 92570

RE: EMERGECY SECONDARY ACCESS TO PROPOSED TENTATIVE TRACT MAP NO. 36337, REINHARDT CANYON (ALSO CALLED MEADOWVIEW)

Mr. Naggar,

In a correction letter issued by Planning on January 6, 2011 the Department requested that the proposed map provide proof of existing secondary access through the Four Seasons Specific Plan as illustrated on the proposed map. In a second correction letter dated January 12, 2012 the Department reiterated this requirement:

The secondary access issue has been the most important issue with this map. Planning staff will not support this map without having the adequate secondary access either recorded in easement form, or secured in fee title before the map progresses to a hearing. Planning staff will not defer the requirement by making it a condition of approval. The access is an important safety issue and must be provided in advance to assure the issue is addressed.

The City of Hemet explained in a letter to the Planning Department dated April 25, 2011:

It appears that the project is proposing a secondary emergency access through the Four Seasons project to the south, within the City of Hemet. However, when the Four Seasons project was approved, it was anticipated that adjacent development would remain at rural levels. The project proponent needs to address the potential impacts of the project on Four Seasons, and whether or not the emergency access easement is sufficient for the number of homes proposed. The inability to be able to provide two points of public access into and out of the canyon is one of the reasons that the City has retained the rural density for this area in our general plan.

Throughout the course of several meetings the Planning Department agreed that secondary access through the Four Seasons project site would meet this requirement if it could be shown to legally exist and Riverside County Fire could also support said access. In an attempt to address these concerns, documents were provided to the County explaining that on March 22, 2012 the City of Hemet recorded easement documents related to a piece of property (Lot N) that separates the proposed map from the Four Seasons Specific Plan. Said documents were reviewed by County Counsel and the County Surveyor. The County has concluded that these documents fail to meet the requirement for emergency secondary access required for the project. Please see attached email from County Counsel that elaborates.

Riverside Office · 4080 Lemon Street, 12th Floor P.O. Box 1409, Riverside, California 92502-1409 (951) 955-3200 · Fax (951) 955-1811

Desert Office · 38686 El Cerrito Road Palm Desert, California 92211 (760) 863-8277 · Fax (760) 863-7555 As previously explained, the Planning Department cannot support the project without appropriate secondary access because the findings cannot be made that the project meets the requirement for public health and safety. Please either provide evidence of adequate secondary access, withdraw the project, or the Department can take the project to the Planning Commission with a recommendation of denial.

Feel free to contact the Matt Straite with any questions- mstraite@rctlma.org or 951-955-8631.

Carolyn Syms Luna, Planning Director

CC:

Reinhart Canyon Associates LLC 8800 North Gainey Center Drive, Suite 255 Scottsdale AZ, 85258

United Engineering Group Att: Chris Morgan 3595 Inland Empire Blvd, Suite 2200 Ontario CA 91764

Deanna Elliano Community Development Director 445 E. Florida Ave. Hemet, CA 92543

Steve Diaz
Battalion Chief / Deputy Fire Marshal
CAL FIRE/Riverside County Fire Department
2300 Market St., Suite 150
Riverside, CA 92501

Y:\Planning Case Files-Riverside office\TR36337\Letter and Correspondence\5-29-12 letter to Mike RE- Access.docx

To: Jeff Stone, Third District County Supervisor

Date: March 13, 2013

We, the people of this community, have been told (even threatened) by Mike Naggar, a public servant himself (The Mayor of Temecula), who may be acting for his own personal gain as his position clearly opposes the interests of the public and the public's safety by his statements of February 26, 2013, indicating his intent to circumvent the Planning Department (who does take the public welfare into consideration).

Mike Naggar, the representative of tentative tract map #36337, states that he is going to take his proposed half-acre SFR plan that has been **denied 3 times** by Riverside County Planning Dept., to the Riverside County Planning Commission and Board of Supervisors for approval. (See attachment "Email Reinhardt Canyon Pending TTC soon going to Planning Commission" dated 2/26/2013.)

Is the Riverside County Planning Commission and Board of Supervisors going to even consider approval of this plan and take full responsibility and accept full Liability of the **Public Safety of the people in the community** and override its own Fire, Flood and Planning Departments, who have **denied** this proposed half-acre development applicant TR #36337 **three times each**, in 2010, 2011, and 2012? (See attachment "Riverside County Planning Case LDC Status for TR #36337.)

It is the Planning Department and the Planning Commission's responsibility to review, catch, and correct mistakes (aka Venable Shuffle) of land uses made in the Riverside County Generalized Plan and not to exacerbate the mistakes that would destroy an existing established community and ignore Public Safety.

Mr. Naggar has also threatened us with possible legal action and expenses. This is absurd, considering exactly who may profit from this development and who may be harmed. Think about it. Where do you stand, Mr. Stone?

FIRE, "PUBLIC SAFETY": Reinhardt Canyon is rated an extreme fire hazard, and is closed to all visitors every year during the fire seasons.

The secondary emergency access proposed by the proposed half-acre development applicant TR #36337 through the Private streets of Four Seasons is a very poor option at best, and has been **denied three times** by Riverside County Fire Department.

The proposed secondary emergency access through the Private streets of Four Seasons by the proposed half-acre development applicant TR #36337 would put the current residents of 300+ people and their livestock that now live in Reinhardt Canyon and the 2000 residents of four Seasons at risk for the possibility of many fatalities in the event of a fire.

The applicant should be required to make a secondary access to the north out of Reinhardt Canyon before any tract map is even considered by the Riverside Planning Commission and the Board of Supervisors. Wouldn't this be more prudent? Would you want the responsibility of the devastating consequences of a major fire on your shoulders?

Half-acre development in Reinhardt Canyon was denied four times from 1985 to 1993 by the Riverside Planning and Fire Departments because of **Public Safety** due to fire risk issues and compatibility to the established equestrian community.

The current proposed half-acre development applicant TR #36337 was denied SFR one-half acre development in Reinhardt Canyon in 2008 by the city of Hemet.

Reinhardt Canyon is in the Sphere of Influence of the City of Hemet's General Plan 2030 adopted and updated May of 2012. This plan has designated land use of 5-acre and 10-acre minimum lot size in Reinhardt Canyon. (See attached "City of Hemet's Land Use Designation map.")

The current proposed half-acre development applicant, TR #36337, has been denied three times, December 21, 2010, April 28, 2011, and August 2, 2012 by the Riverside County Fire Department because of **Public Safety** due to fire risk issues. (See attachment Riverside County Planning Case LDC Status for TR #36337.)

FLOOD, "PUBLIC SAFETY": The Four Seasons Development has inadequate drainage capacity to handle the increased flow of water from the proposed half-

acre development in Reinhardt Canyon. The proposed half-acre development in Reinhardt Canyon would put the **Public Safety** of Four Seasons and current residents of Reinhardt Canyon at risk for fatalities.

The current proposed half-acre development applicant, TR #36337, in Reinhardt Canyon has been **denied** by the Riverside County Flood Department **three times**, January 12, 2011, May 9, 2011, and August 30, 2012 (See attachment Riverside County Planning Case LDC Status for TR #36337.)

COMPATIBILITY, "PUBLIC SAFETY": The Proposed half-acre development is not compatible to the current established five-acre minimum equestrian community that now exists in and around Reinhardt Canyon. The increased traffic volume by a half-acre SFR development would create a Public Safety risk issue for the current equestrian community.

Would the Riverside County Planning Commission allow a 10-unit apartment building to be built in a single-family residential community? An 8-year-old child could see that 10 is not compatible to 1 (1/2 acre lots next to 5 acre lots).

The Riverside County Planning Department has **denied** the current proposed one-half acre development TR #36337 in Reinhardt Canyon **three times**, April 7, 2011, January 12, 2012, and October 31, 2012. (See attachment Riverside County Planning Case LDC Status for TR #36337.)

The Riverside County General Plan Advisory committee (GPAC) recommends five-acre lots in Reinhardt Canyon.

There is now a General Plan Amendment #960 to restore Reinhardt Canyon to rural residential five-acre minimum in Reinhardt Canyon sitting on the Riverside County Principle Planner's desk for the last two years waiting to be adopted to the current General Plan to correct the mistakes made (Venable Shuffle) on the 2003 land use generalized plan.

It is Blatantly Obvious that Mike Naggar and Company, representative for the development of tract map #36337, is putting dollars (Profit) before **Public Safety**.

I'll say it again, "Is the Riverside County Planning Commission and the Riverside County Board of Supervisors going to even consider approval of a plan and take full responsibility and accept full Liability for the **Public Safety** of the people in the community and override its own Fire, Flood, and Planning Departments, who have **denied** this half-acre developer applicant TR #36337 **three times each**, in 2010, 2011, and 2012?"

Sincerely,

Cash Hovivian

cc: Greg Lansing
John Petty
Olivia Barnes
Matt Straite
Gene Hikel
The Press-Enterprise Editor





#### PLANNING CASE LDC STATUS FOR TR36337

Online Services

#### Results for: TR36337 as of 3/13/2013 11:01:18 PM

DEPARTMENT	STATUS		HETCH HE	
ARCHAEOLOGIST		RECEIVED	ASSIGNED	COMPLETED
ENV. HEALTH	Approved-wConditions	07/31/2012	08/20/2012	08/20/2012
FIRE	Approved-wConditions	07/31/2012	08/15/2012	08/15/2012
GEOLOGIST	DENIED	07/31/2012	08/02/2012	08/02/2012
B&S: GRADING	DENIED	07/31/2012	08/16/2012	08/16/2012
PARKS & REC.	DENIED	07/31/2012	08/01/2012	08/15/2012
	Assigned-InReview	07/31/2012	09/06/2012	
PLANNING	DENIED	07/31/2012	10/31/2012	10/31/2012
BIOLOGIST	Approved-wConditions	07/31/2012	08/23/2012	08/23/2012
RIVERSIDE FLOOD	DENIED	07/31/2012	08/30/2012	08/30/2012
TRANS. DEV. REVIEW	Walting	07/31/2012		.,,,,,,,,,,,,,,,,,,,,,,,,,,,,,,,,,,,,,,
ARCHAEOLOGIST	Approved-wConditions	04/07/2011	04/12/2011	04/12/2011
ENV. HEALTH	Approved-wConditions	04/07/2011	05/11/2011	06/28/2011
FIRE	DENIED	04/07/2011	04/28/2011	04/26/2011
GEOLOGIST	DENIED	04/07/2011	05/11/2011	05/11/2011
B&S: GRADING	DENIED	04/07/2011	04/12/2011	05/11/2011
LANDSCAPE REVIEW	Passed	04/07/2011	- 1, 12, 2021	07#30/2012
PALEONTOLOGIST	Approved wConditions	04/07/2011	05/11/2011	05/11/2011
PARKS & REC	Passed	04/07/2011	V-0, \$2, 2011	07/30/2012
PLANNING	DENIED	04/07/2011	01/12/2012	
BIOLOGIST	DENIED	04/07/2011	04/28/2011	01/12/2012
RIVERSIDE FLOOD	DÉNIED	04/07/2011	05/09/2011	04/28/2011
TRANS. DEV REVIEW	DENIED	04/07/2011	05/03/2011	05/19/2011
TRANS, TRAFFIC STUDY	Passed	04/07/2011	03/03/2011	05/03/2011
ARCHAEOLOGIST	STOPPED	12/15/2010	******	07/30/2012
ENV. HEALTH	DENIED	12/15/2010	12/15/2010	04/07/2011
FIRE	DENIED	12/15/2010	12/28/2010	12/28/2010
GEOLOGIST	DENIED		12/21/2010	12/21/2010
B&S GRADING	DENIED	12/15/2010	01/05/2011	01/05/2011
LANDSCAPE REVIEW	DENIED	12/15/2010	12/16/2010	01/04/2011
PALEONTOLOGIST	Approved-wConditions	12/15/2010	12/20/2010	12/20/2010
PARKS & REC.	DENIED.	12/15/2010	01/05/2011	01/05/2011
PLANNING	DENIED	12/15/2010	01/05/2011	01/05/2011
BIOLOGIST	DENIED	12/15/2010	12/29/2010	04/07/2011
RIVERSIDE FLOOD	DENIED	12/15/2010	12/15/2010	12/15/2010
TRANS DEV REVIEW	DENIED	12/15/2010	01/12/2011	01/12/2011
TRANS. TRAFFIC STUDY	STOPPED	12/15/2010	01/06/2011	01/06/2011
	- CFF LID	12/15/2010		04/07/2011

#### Department Legend

- B&S Building & Safety Department
- ENV. HEALTH Environmental Health Department
- EPD Environmental Programs
- TRANS. DEV. REVIEW Transportation Dept. Development Review

#### Status Legend

- Approved Approved by specific dept.
- Approved-wConditions Approved by specific dept. with conditions
- Assigned Currently in review by specific dept.
- DENIED Denied by specific dept.

From: Mike Naggar < mike@mikenaggar.com>

To: Eugene Hikel < ehikel@msn.com>

Cc: Cash Hovivian < cashhovivian @yahoo.com>; Jeff Stone < JESTONE@rcbos.org>; Gregory Lansing < GLansing@lansingcompanies com>; Mike Naggar < mike@mikenaggar com>; John Petty

<iohn@idodevelopment.com>; Olivia Barnes < OBBarnes@rcbos.org>; Matt Straite <MSTRAITE@rotlina.org>

Sent: Tuesday, February 26, 2013 7:45 AM

Subject: Reinhardt Canyon-Pour Seasons Pending TTM soon going to Planning Commission.

#### Gene,

Ok. fair enough... I am a problem solver. I have no skin in the game other then to make sure everyone gets what they want. I have a long history of this as I have been in the development industry for 30 years. Of course a google search of my name will bring up a host of information about me. The point, who I am is very transparent. There is no mystery about me and my motives. It is in this vein I write. My fear, based on experience is this is heading the courts. What you are witnessing now is the applicant exhausting their administrative remedies. In essense, finishing the process. It is required before a law suit can be filed.

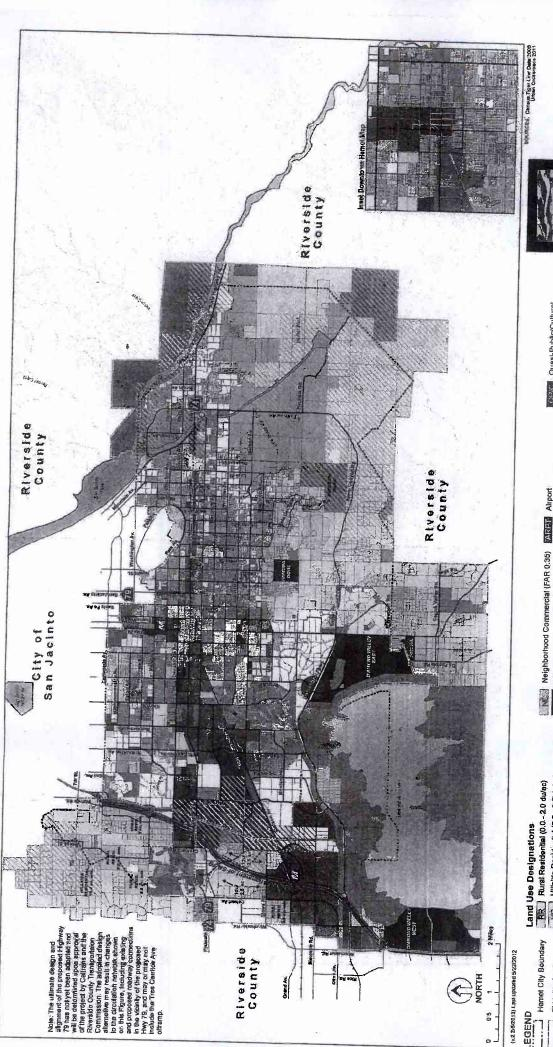
The people who bought this property in excess of 7 million are people just like you. Investors. Not fat cat developers. At the end of the line it's just people. The county, through what ever mechanism right or wrong changed the zoning on this property in 2003. Along comes this investment group in 2004 (McRae) with investor money and buys this property totally relying on the fact the county knew what is was doing. They bought the property under its current zoning. Mistake by the county? Who knows? But this is greater then " sorry buddy, too bad it did not work out" Does anyone really think the current owners are just going to walk away from 7 mil?

What was done to these people was wrong. How Hemet treated them was wrong. The worst of government. The very thing we have all recently learned to abhor about government. It's cost them another 1 mil.

The recent adding of language to the easement was totally illegally. However, Hemet had made some serious mistakes with the Four Seasons Project and has not followed through with conditions of approval for flooding and in this case getting the property under which Four Seasons Was CONDITIONED for the access. When we pointed it out they went and got the property but added the word "existing" Gents, There is an easement and all the evidence points to it. Thats why the county changed the general plan. It was a condition of Four Seasons Approval. It is why the Four Seasons project was allowed to land lock the property. Hemet blew it then, and is blowing it now. The county recognized the easement already in a number of ways in the past, with past maps. Your very own documents require your community to go open the gates in the event of an emergency to let people from the areas outside your community through,

7 mil was spent on substantial reliance on the county's general plan. These people are not evil. They are victims!

Now having said that, if you have done any research on me you will know I have stood against bad development, done petitions drives and have even been sued by developers ( and won). I



Quasi-Public/Cultural Public Facilities Park/Recreation Open Space

School

Office Professional (FAR 2.0)

Business Park (FAR 0.60) Industrial (FAR 0.45)

9 6

Community Commercial (FAR 0.40)

Regional Commercial (FAR 0.50)

Mixed Use (varies)

Low Medium Density Residential (5.1 - 8.0 du/ac)

MOR HDF.

Sphere of Influence

Plaining Area

HR LDR.

High Density Residential (18.1 - 30.0 du/ac) Very High Density Residential (30.1 - 45.0 du/ac) Medium Density Residential (8.1 - 18.0 du/ac) Low Density Residential (2:1 - 5.0 du/ac) Hillside Residential (0:0 - 0.5 du/ac)

Railroad Medrolink (General Location)

M

Creek/Canal River/Lake

Interim Alrport Overlay Zone

Environmental Management Area

//// Areas subject to MSHCP criteria

Hemet General Plan Figure 2.1



**Board of Directors** 

August 2, 2012

President and Treasurer Joseph J. Kuebler, CPA

Riverside County Fire and Health Department 3595 Inland Empire Blvd. #2200 Ontario, CA 91764

Vice President Philip E. Paule

Dear Beau D. Copper:

Ronald W. Sullivan Randy A. Record David J. Slawson

Meadowbrook Project (TTM 36337) Sewer Capacity APN: 455-080-004. 024 & 455-090-027, 029, 031

General Manager
Paul D. Jones II, P.E.

The proposed project contains approximately 173 Equivalent dwelling units (EDU), which would generate a demand for approximately 0.13 MGD. EMWD Perris Treatment Plant has the adequate treatment capacity to handle the

Director of The Metropolitan Water District of So. Calif. Randy A. Record

Should you have any questions or need additional information, please contact me at extension 4447.

Board Secretary and Assistant to the General Manager Rosemarie V. Howard

Sincerely,

Re:

Legal Counsel
Lemieux & O'Neill

Fred Azimie

Civil Engineering Associate II

proposed sewer discharge.

New Business Development Department



#### PECHANGA INDIAN RESERVATION

Temecula Band of Luiseño Mission Indians

Post Office Box 1477 • Temecula, CA 92593 Telephone (951) 770-6000 Fax (951) 695-1778

August 1, 2011

Tribal Chairman: Mark Macarro

Council Members:
Mark Calac
Corrine Garbani
Andrew Masiel, Sr.
Russell "Butch" Murphy
Kenneth Perez
Benjamin "Ben" Vasquez

Tribal Treasurer: Christina McMenamin

Tribal Secretary: Louise Burke

#### VIA E-MAIL and USPS

Ms. Leslie Mouriquand
County Archaeologist & Tribal Liaison
County of Riverside TLMA
38686 El Cerrito Road, MS 4035
Palm Desert, CA 92211

Re: Pechanga Tribe Comments on Tract Map 36337

Dear Ms. Mouriquand:

This comment letter is written on behalf of the Pechanga Band of Luiseño Indians (hereinafter, "the Tribe")<sup>1</sup>, a federally recognized Indian tribe and sovereign government, in response to an SB18 consultation (6-1-11); a field visit (7-7-11); and additional information that the Tribe is requesting for the Project.

The Tribe formally requests, pursuant to Public Resources Code §21092.2, to be notified and involved in the entire CEQA environmental review process for the duration of the above referenced project (the "Project"). Please add the Tribe to your distribution list(s) for public notices and circulation of all documents, including environmental review documents, archeological reports, and all documents pertaining to this Project. The Tribe further requests to be directly notified of all public hearings and scheduled approvals concerning this Project. Please incorporate these comments into the record of approval for this Project as well.

The Tribe submits these comments concerning the Project's potential impacts to cultural resources in conjunction with the environmental review of the Project and to assist the County in preparing appropriate avoidance measures for the cultural resources that currently exist on the property as well as those that will be discovered during development of this Project. The proposed Project sits within a large complex of villages that stretches for several miles – from south of Sóovamay (Diamond Valley) to Paavo' (Mystic Lake) and Lake Perris on the north. This region contains multiple Luiseño place names reflecting the activities that the ancestors carried on centuries ago, including places named in the creation songs, plant gathering areas,

<sup>&</sup>lt;sup>1</sup> This document was prepared by Dr. Lisa Woodward with a Ph.D in Native American Studies from the University of California, Davis and Anna Hoover, Registered Professional Archaeologist (RPA) with a M.A. in anthropology from University of California, Riverside.

springs and even historic places. Physical remnants include tóota yixélval (rock art), kitchens and domestic areas, ceremonial areas, midden and human remains. The importance of this area is immeasurable.

## THE COUNTY OF RIVERSIDE MUST INCLUDE INVOLVEMENT OF AND CONSULTATION WITH THE PECHANGA TRIBE IN ITS ENVIRONMENTAL REVIEW PROCESS

It has been the intent of the Federal Government<sup>2</sup> and the State of California<sup>3</sup> that Indian tribes be consulted with regard to issues which impact cultural and spiritual resources, as well as other governmental concerns. The responsibility to consult with Indian tribes stems from the unique government-to-government relationship between the United States and Indian tribes. This arises when tribal interests are affected by the actions of governmental agencies and departments. In this case, it is undisputed that the project lies within the Pechanga Tribe's traditional territory. Therefore, in order to comply with CEQA and other applicable Federal and California law, it is imperative that the County of Riverside consult with the Tribe in order to guarantee an adequate basis of knowledge for an appropriate evaluation of the Project effects, as well as generating adequate mitigation measures.

## LEAD AGENCY CONSULTATION WITH THE PECHANGA TRIBE REQUIRED PURSUANT TO CAL. GOVT. C. §§ 65351, 65352, 65352.3, AND 65352.4 (SENATE BILL 18 – TRADITIONAL TRIBAL CULTURAL PLACES LAW)

As a Specific Plan will be processed on this Project, the Lead Agency is required to consult with the Pechanga Tribe pursuant to a State law entitled Traditional Tribal Cultural Places (also known as SB 18; Cal. Govt. C. § 65352.3). The purpose of consultation is to identify any Native American sacred places and any geographical areas which could potentially yield sacred places, identify proper means of treatment and management of such places, and to ensure the protection and preservation of such places through agreed upon mitigation (Cal. Govt. C. 65352.3; SB18, Chapter 905, Section 1(4)(b)(3)). Consultation must be government-to-government, meaning directly between the Tribe and the Lead Agency, seeking agreement where feasible (Cal. Govt. C. § 65352.4; SB18, Chapter 905, Section 1(4)(b)(3)). Lastly, any information conveyed to the Lead Agency concerning Native American sacred places shall be confidential in terms of the specific identity, location, character and use of those places and associated features and objects. This information is not subject to public disclosure pursuant the California Public Records Act (Cal. Govt. C. 6254(r)).

<sup>&</sup>lt;sup>2</sup>See e.g., Executive Memorandum of April 29, 1994 on Government-to-Government Relations with Native American Tribal Governments, Executive Order of November 6, 2000 on Consultation and Coordination with Indian Tribal Governments, Executive Memorandum of September 23, 2004 on Government-to-Government Relationships with Tribal Governments, and Executive Memorandum of November 5, 2009 on Tribal Consultation.

<sup>3</sup> See California Public Resource Code §5097.9 et seq.; California Government Code §§65351, 65352.3 and 65352.4

## DUE TO THE SIGNIFICANT ENVIRONMENTAL AFFECTS OF THE PROPOSED PROJECT, THE COUNTY MUST PREPARE AN ENVIRONMENTAL IMPACT REPORT

Our primary goal for participation in this Project is to ensure that the important and significant Luiseño cultural resources, known to the Tribe for generations and which were verified during the archaeological survey, are preserved and protected. Both the Tribe and the County are aware that multiple, significant resources exist on the Project site and that there is no doubt that additional resources exist subsurface. Further, as we argue below that this area is part of a much larger complex of villages; thus making it even more significant than the individual resources that are already known to exist on the property.

Based on the information available to the County, the Project will have a significant effect on cultural resources (in addition to other environmental components) and thus, an environmental impact report must be prepared for this Project. (See Public Resources Code §§21100, 21151; 14 Cal. Code Regs §15064(a)(1) and (f)(1).) Given the wealth of cultural resources already known to exist on the site as well as those recently identified, a finding that there is not substantial evidence that the Project may significantly affect the environment cannot be made by the County. As such, a mitigated negative declaration is improper for this Project.

Further, the Tribe requests, under SB 18 and CEQA, continued consultation and review of the Project materials so that appropriate avoidance measures and conditions of approval are developed. We also request to work with the Applicant and the County on the design of the Project, including any fire access roads or similar requirements and the placement of utilities, to avoid impacts to the **known** resources on this site. CEQA mandates avoidance of impacts and in this situation, when we know the location of multiple cultural resources, the Project must be designed to avoid impacting these invaluable and irreplaceable sites.

While we know that there are resources subsurface, as verified by testing in the area contemplated for the fire access road, we understand that avoidance measures for <u>inadvertent finds</u> will have to be developed as part of the mitigation for those resources. The Tribe requests, and CEQA supports, avoidance of all impacts to such resources and this must be built into any mitigation measures prepared for this Project.

<sup>&</sup>lt;sup>4</sup> On July 7, 2011, the Tribe conducted a field visit during which the archaeological consultant was engaged in testing for the proposed fire road alignment. We were informed at that time that there were positive test pits and later told that additional pits were identified as positive after we had left the area. As such, there clearly are subsurface resources on the property.

#### PECHANGA CULTURAL AFFILIATION TO PROJECT AREA

The Pechanga Tribe asserts that the Project area is part of Luiseño, and therefore the Tribe's, aboriginal territory as evidenced by the existence of Luiseño place names, tóota yixélval (rock art, pictographs, petroglyphs), village complexes, human remains and an extensive Luiseño artifact record within the boundaries of and a close proximity to the Project. This culturally sensitive area is affiliated with the Pechanga Band of Luiseño Indians because of the Tribe's cultural ties to this area as well as extensive history with the County of Riverside and projects within the area.

The Pechanga Tribe's knowledge of our ancestral boundaries is based on reliable information passed down to us from our elders; published academic works in the areas of anthropology, history and ethno-history; and through recorded ethnographic and linguistic accounts. Many anthropologists and historians who have proposed boundaries of the Luiseño traditional territory have included the Project area in their descriptions (Kroeber 1925<sup>5</sup>; Drucker 19396; Heizer and Whipple 19517; Smith and Freers 19948). With the exception of Smith and Freers, these boundaries were determined from information provided to the ethnographers by Luiseño consultants. The boundary determinations were based upon multiple factors including language, village locations, oral tradition, personal beliefs, etc. Smith and Freers made their determination utilizing known rock art sources.

D. L. True, C. W. Meighan, and Harvey Crew9 stated that the California archaeologist is blessed "with the fact that the nineteenth-century Indians of the state were direct descendents of many of the Indians recovered archaeologically, living lives not unlike those of their ancestors." Similarly, the Tribe knows that their ancestors lived in this land and that the Luiseño peoples still live in their traditional lands. While we agree that anthropological and linguistic theories as well as historic accounts are important in determining traditional Luiseño territory, the Pechanga Tribe asserts that the most critical sources of information used to define our traditional territories are our songs, creation accounts and oral traditions. Luiseño history begins with the creation of all things at 'éxva Teméeku (EHK-vah Te-MEH-koo), known today as Temecula. The first people or Káamalam (KAH-mah-lam) were born at this location and dispersed to all corners of creation (what is today known as Luiseño territory). The last of the Káamalam born was Wuyóot (We-YOUGHT). He was innately gifted with ayélkwish (ah-YELL-kwish) or knowledge, and he learned how to make the first food, tóovish (TOH-vish, white clay), to feed the Káamalam. It is

<sup>6</sup> Phillip Drucker 1939. Culture Element Distribution, V, Southern California. University of California Publications in American Archaeology and Ethnology, Vol. 1.

<sup>7</sup> Robert F. Heizer and M.A. Whipple 1951. The California Indians. University of California Press, Berkeley.

<sup>8</sup> Gerald A. Smith and Steven M. Freers 1994. Fading Images: Indian Pictographs of Western Riverside County. Riverside Museum Press, Riverside, Ca.

D. L. True, C. W. Meighan, and Harvey Crew. Archaeological Investigations at Molpa, San Diego County, California, University of California Press 1974 Vol. 11, 1-176

<sup>&</sup>lt;sup>5</sup> Alfred. L. Kroeber 1925. Handbook of the Indians of California. Bulletin 78, Bureau of American Ethnology, Government Printing Office, Washington D.C.

said Wuyóot gave the people ceremonial songs when he lived at 'éxva Teméeku.' While the following creation account is a brief summary, it does demonstrate that the Luiseño people have knowledge of and are affiliated with the Project area.

According to the creation narratives, Wuyóot was poisoned, and in an attempt to be cured, he visited several hot springs within Luiseño territory. The First People followed Wuyóot throughout the territory and he named the places as they traveled. Upon Wuyóot's death, he was taken to 'éxva Teméeku and cremated. Wuyóot's passing was the first death of the Káamalam and they were frightened by the event. A traditional song recounts the travels of eagle, as he searches for a place where there was no death. His travels begin at Temecula, flying north to San Bernardino and then to the east, south, and west through Julian, Cuyamaca, and Palomar, and returning to Temecula. His flight took him through this area. After a Grand Council of the Káamalam, they dispersed from 'éxva Teméeku, establishing villages and marking their territory. The first people also became the mountains, plants, animals and heavenly bodies.

Many traditions and stories are passed from generation to generation by songs. One of the Luiseño songs recounts the travels of the people to Elsinore after a great flood (DuBois 1908). From here, they again spread out to the north, south, east and west. Three songs, called Montivol, are songs of the places and landmarks that were destinations of the Luiseño ancestors, several of which are located near, and may include, the Project area. They describe the exact route of the Temecula (Pechanga) people and the landmarks made by each to claim title to places in their migrations (DuBois 1908:110). In addition, Pechanga elders state that the Temecula/Pechanga people had usage/gathering rights to an area extending from Rawson Canyon on the east, over to Lake Mathews on the northwest, down Temescal Canyon to Temecula, eastward to Aguanga, and then along the crest of the Cahuilla range back to Rawson Canyon. The Project area is located within the south central area of this culturally affiliated territory. The Native American Heritage Commission (NAHC) Most Likely Descendent (MLD) files substantiate this habitation and migration record from oral tradition. These examples illustrate a direct correlation between the oral tradition and the physical place; proving the importance of songs and stories as a valid source of information outside of the published anthropological data.

Tóota yixélval (rock art) is also an important element in the determination of Luiseño territorial boundaries. Tóota yixélval can consist of petroglyphs (incised) elements, or pictographs (painted) elements. The science of archaeology tells us that places can be described through these elements. Riverside and Northern San Diego Counties are home to red-pigmented pictograph panels. Archaeologists have adopted the name for these pictograph-versions, as defined by Ken Hedges of the Museum of Man, as the San Luis Rey style. The San Luis Rey style incorporates elements which include chevrons, zig-zags, dot patterns, sunbursts, handprints,

Constance DuBois 1908. The Religion of the Luiseño Indians of Southern California. University of California Publications in American Archaeology and Ethnology 8(3):69-186.
 Ibid.

net/chain, anthropomorphic (human-like) and zoomorphic (animal-like) designs. Tribal historians and photographs inform us that some design elements are reminiscent of Luiseño ground paintings. A few of these design elements, particularly the flower motifs, the net/chain and zig-zags, were sometimes depicted in Luiseño basket designs and can be observed in remaining baskets and textiles today.

An additional type of toota yixelval, identified by archaeologists also as rock art or petroglyphs, are cupules. Throughout Luiseño territory, there are certain types of large boulders, taking the shape of mushrooms or waves, which contain numerous small pecked and ground indentations, or cupules. Many of these cupule boulders have been identified within the Project boundaries as well as within a few hundred feet to a few miles of the Project. Additionally, according to historian Constance DuBois:

When the people scattered from Ekvo Temeko, Temecula, they were very powerful. When they got to a place, they would sing a song to make water come there, and would call that place theirs; or they would scoop out a hollow in a rock with their hands to have that for their mark as a claim upon the land. The different parties of people had their own marks. For instance, Albañas's ancestors had theirs, and Lucario's people had theirs, and their own songs of Munival to tell how they traveled from Temecula, of the spots where they stopped and about the different places they claimed (1908:158).

As noted above, the Project area is located within a highly sensitive area of Luiseño territory and contains a portion of a much larger complex of villages that stretches for many miles: from south of Sóovamay (Diamond Valley Lake); along Chéexayam Pum'wáppivu and Anó' Pótma (the Double Buttes area) and Hunáalmo (the current community of Winchester); along the eastern and western sides of the Lakeview Mountains, including Mu'áttava; to Paavo' (Mystic Lake) and Lake Perris on the north. Multiple other smaller, and possibly related, Luiseño areas are located nearby this general area, some of which are defined by place names such as Páyve, Hawara, Su'ishpa, Chappava, Tutpáama, and Pochéeya. Due to concerns regarding confidentiality, the Tribe would be happy to meet with the County and the Applicant to discuss the specifics of this area in additional detail.

Thus, our songs and stories, our indigenous place names, as well as academic works, demonstrate that the Luiseño people who occupied what we know today as Mystic Lake, Lake Perris, Winchester, Homeland and the areas in between are ancestors of the present-day Luiseño/Pechanga people, and as such, Pechanga is culturally affiliated to this geographic area.

The Tribe welcomes the opportunity to meet with the County of Riverside to further explain and provide documentation concerning our specific cultural affiliation to lands within your jurisdiction.

### COMMENTS ON THE 2007 ARCHAEOLOGICAL STUDY

The Tribe has reviewed the 2007 ASM Affiliates Archaeological Report<sup>12</sup> (hereinafter the 'study') conducted for the previously proposed Canyon Trails project. The Tribe understands that this study will be utilized for the current Project, TR 36337, as it is within the recommended five year timeframe for archaeological updates and it covers the entirety of the proposed Project.

The Tribe has three primary concerns. First, the study indicates that the Project area lies within both the Cahuilla and Luiseño ancestral territories. The Tribe has conducted extensive research on this area of western Riverside County and believes that this has always been Luiseño territory. Second, we have concerns with the lack of discussion regarding the historical importance of this area. And third, the Tribe does not agree with the study's conclusion that only three of the 'sites' in the area are significant per CEQA and the California Register of Historic Resources (CRHR). As we have repeatedly argued, all cultural sites are significant to the Tribe as they are remnants of their ancestors. We understand that cultural resources must be analyzed per CEQA criteria; however, the Tribe believes that looking at each site independent of each other is an outdated archaeological method. For various reasons, the sites located within the Project boundaries, as well as those located in close proximity, should be viewed as related to each other and analyzed as comprising one large habitation area.

#### 1. The Project Lies Within Luiseno, not Cahuilla Territory

While the Luiseño Creation story maintains that our people were created and thus have always lived in this area, the 2007 study states that the "Ethnographies of the region alternately report the territory as traditionally utilized by the Cahuilla, predominately associated with desert and mountain environments, or the Luiseno, who were more closely linked to the Pacific coast and coastal ranges (Bean 1978; Bean and Shipek 1978; Kroeber 1925). The San Jacinto Valley, encompassed within the study area, may have represented a meeting place or joint use area of the two linguistically related peoples." The Tribe argues that there is ample evidence that supports continuous Luiseño occupancy in this area, as provided below.

It is fairly common knowledge that ethnographers often change their tribal territory boundaries for each new study or publication based upon who their informants are/were. In return, this makes it difficult for researchers to choose one preferred map since they can often differ quite significantly. In the instance of this study, it is clear that the authors' recitation of Bean, Bean and Shipek and Kroeber is meant to address this confusion as Kroeber reflects this territory as Luiseño while the Bean maps indicate this as Cahuilla. The Tribe knows it is important in any academic or scientific analysis to provide all information and adequately explain why one view was chosen over another. The 2007 study does not provide this

<sup>&</sup>lt;sup>12</sup> Canyon Trails Archaeological Resources Phase I and Il Studies, Hemet, California. Prepared for the City of Hemet by ASM Affiliates, Inc. Iversen, David R.; Scott Wolf and John C. Cook. May 2007
<sup>13</sup> Ibid, Cultural Setting: Ethnohistoric Period, page 6

clarification and without proper research and a solid foundation for such a conclusion, the study cannot support the supposition that this area was also used by the Cahuilla.

For instance, our research shows that there are substantial differences between the referenced maps of Bean (1978) and Bean and Shipek (1978) and that of Bean and Saubel's (1972) work, which was not referenced, but which clearly shows the Project area in Luiseño territory (see Figure 1), 15 as well as the map in Bean's 1972 work 16, which is almost identical to the Bean and Saubel map. Comparing these 1972 maps with the 1978 maps, six years later, shows Bean's 17 Cahuilla territory map greatly altered from the earlier studies which extends the Cahuilla tribal boundary into what was previously associated with the Luiseño – without explanation, north and west to Riverside.

What is more important is that the entire area west of the San Jacinto Mountains on Bean's 1978 map lacks Cahuilla place names, which fails to support Bean's revision<sup>18</sup> (Figure 2). All the Cahuilla locations exhibiting names on the map are in the Cabazon Valley, east of the Santa Rosa Mountains and east of Palomar Mountain. The places named in the northwest region of Cahuilla territory, which the Luiseño believe to be their territory, share the same locational names (Figure 3). It should be noted that both of Bean's maps created in 1972 are clearly adapted from Kroeber (used in the study), who places the Project site squarely within Luiseño territory. Further, Bean uses informants that are nearly a half-century younger than, for instance, Kroeber's informants who may be assumed to have had more accurate knowledge of the territories.

15 Bean and Saubel 1972, p. 8
16 Bean 1972 frontspiece

<sup>18</sup> Bean 1978, p. 576 <sup>19</sup> Kroeber 1925.

<sup>&</sup>lt;sup>14</sup> Bean, Lowell J., and Katherine S. Saubel. Temalpakh (from the Earth): Cahuilla Indian Knowledge and Usage of Plants. Malki Museum Press, Banning, California, 1972

<sup>&</sup>lt;sup>17</sup> Lowell J. Bean 1978. Cahuilla. In *Handbook of North American Indians, Volume, 8, California*, edited by Robert Heizer, pp. 575-587, Smithsonian Institution, Washington D.C.

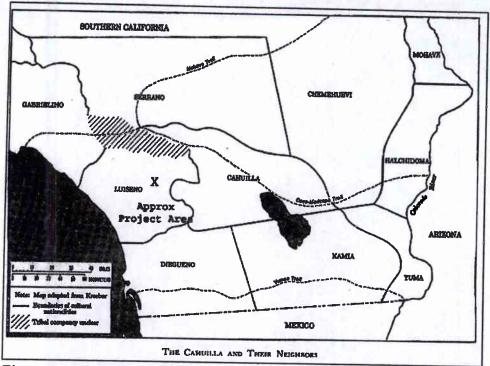


Figure 1: Bean 1972, front piece.

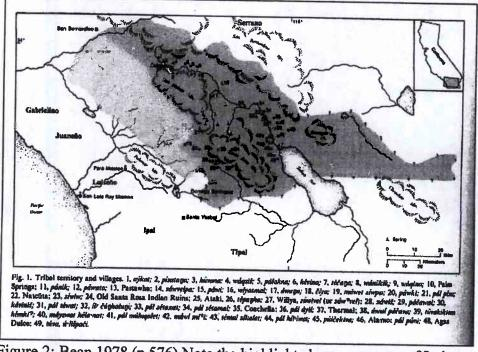


Figure 2: Bean 1978 (p.576) Note the highlighted area was part of Luiseño territory (Bean 1972 and Bean and Saubel 1972) and is devoid of Cahuilla place names.

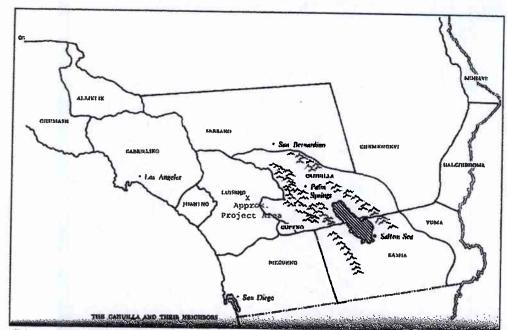


Figure 3: Bean and Saubel 1972 (p 8) Note on both of these maps, Luiseño territory is much larger than depicted on the Luiseno and Cahuilla map in Bean 1978.

The lack of Cahuilla place names on the Bean 1978 map is often disregarded. Rather, ethnographic information from Francisco Patencio's Stories and Legends of the Palm Springs Indians is generally used to provide information that would support Bean's and the study's interpretation that the Project area is in Cahuilla territory. However, review of Patencio's stories show that they are accounts of the First People and their travels, of which several appear to be part of the Cahuilla Bird Song repertoire. The story "Some of the Early People" is about the First People who flew to particular mountains, named them and then their descendants settled in the Santa Rosa Mountains and San Felipe Valley, which is located southeast of Los Coyotes Reservation. The Luiseño also have names for these mountains, but they do not claim they are in their territory. "Esel I hut" is about a man who is traveling from the north and passes through "Moreno country", "Hemet Point", and arrives at a village at "the end of the Santa Rosa range...the place of the Mo moh pechem people" where he slays the sky animal, To quassto hot and from there he travels on to Imperial Valley.

In the migration story "Yellow Body, Head Man of Moreno", it is said that he lived "in the west side of Deep Canyon with his people, and called the place *Pan ox su*, which was the name of the tribe,"; however, he sent his family to live at Santa Rosa Mountain and, as the story

<sup>&</sup>lt;sup>20</sup> Patencio, Francisco. Stories and Legends of the Palm Springs Indians, Privately Printed, Caroline S. Snyder, Palm Springs, 1943.

Lerch and Cannon 2008, p. 22.

<sup>&</sup>lt;sup>22</sup> Patencio 1943, p.33-34.

<sup>&</sup>lt;sup>23</sup> Patencio 1943, p.35-37.

goes, he went to the "desert on the other side of the mountain in which were settled many people, and lived there among them." This story is similar to the Acjachemen (Juaneño) migration account, even though the Acjachemen territory is a hundred miles from the Cahuilla in the area of San Juan Capistrano. Their first leader left the village of Sejat, which is in Gabrielino territory and is a known Gabrielino village, and relocated to a place they named Putuitum. The Acjachemen today recognize Sejat as a Gabrielino place and do not claim any ties to that area, even though their creation story says they originated from that location. In other words, even though the story speaks to traveling through a particular area, it does not mean that the tribe claims that area as part of its aboriginal territory. Simply naming a location in a story does not mean it is being claimed as part of the tribe's territory.

Kroeber was also listed in the study. His territory boundary information was collected in 1903 and 1904 from consultants of various tribal affiliations. Additional unpublished information about the Luiseño eastern territory boundary was provided by Harrington's Diegueño consultant Angel Quilp, who was said to be about 100 years old in 1925. Quilp told Harrington:

"the very impt. [important] tradition he has heard that the San Luiseños were originally in the Cahuilla Valley and that they were driven out of there by a war with the Cahuillas. The S. Luiseños then came down by Aguanga. An. [Angel] added that this is a tradition he has heard."<sup>27</sup>

This statement suggests Quilp heard this information from his elders who possibly lived before or during missionization. Kroeber may have learned the same information from his Luiseño consultants who were of Quilp's generation, thus drawing his Luiseño eastern border to include Soboba and Aguanga up to San Jacinto, Tahquitz and Cahuilla Peaks points which are along the boundary (Figure 3).

<sup>25</sup> Boscana, Geronimo Fr. Chinigchinich. Malki Museum Press, 1978.

<sup>&</sup>lt;sup>24</sup> Patencio 1943, p. 37-40.

<sup>&</sup>lt;sup>26</sup> Kroeber, A. L. Shoshonean Dialects of California. *University of California Publications in American Archaeology and Ethnology*, 4(3):66-165, 1907.

<sup>&</sup>lt;sup>27</sup> John P. Harrington 1986. The Papers of John P. Harrington in the Smithsonian Institution 1907-1957. Microfilm Volume 3 California/Basin. Kraus International Publications, White Plains, N.Y. This place name trip can be found on reel 119, frame 083.

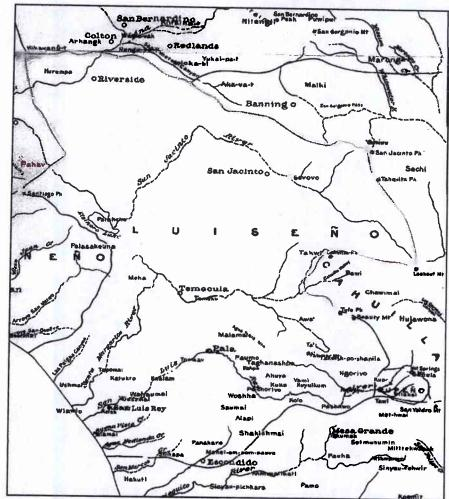


Figure 3: Kroeber's map, 1925. Highlighting added on northern and eastern Luiseño territory boundaries.

Most of the ethnographic evidence available suggests the Cahuilla moved into the areas adjacent to, and by association into, the project area after European contact. Kroeber's 1907 article "Shoshonean Dialects of California" includes information on territory boundaries for each of the southern California Uto-Aztecan languages. With information provided by consultants, BIA agents, and historic accounts, he determined the Cahuilla moved into the San Bernardino area during the 1840s-1850s.

"San Bernardino valley has been attributed both to the Cahuilla and the Serrano. The Indians now living in the valley are mainly Serranos, and the statements of Indians in other parts of Southern California also give this fruitful region to the Serrano as part of their original habitat. ...Dr. John R. Swanton of the Bureau of American Ethnology has kindly furnished the information, supplied him by a Serrano school girl named Morengo, on the authority of her uncle, that her people formerly occupied San Bernardino valley and San Gorgonio pass to a point eastward just beyond Banning, but not the San Jacinto

mountains. ...Statements made by the Yuman Mohave strengthen the probability that San Bernardino belonged to the Serrano. San Bernardino and Colton, they say, belonged to the Hanyuveche, the Serrano. The Hakwiche or Cahuilla were not there. The San Bernardino mountains as far east as north or northeast of Indio belonged to the Serrano and not to the Cahuilla. The San Jacinto mountains were Cahuilla. 28

Kroeber also proposes the Cahuilla were "brought by the Franciscans to the San Bernardino mission station attached to mission San Gabriel, and this fact may be responsible for the statements assigning this region to the Cahuilla." Strong concurs with Kroeber's statement and verified the information with one of his Mountain Cahuilla consultants, Alec Arguello, who stated he had lived in the San Timoteo pass.

"five Mountain Cahuilla clans under the leadership of Juan Antonio, a well known captain, were brought to the district in about the year 1846. They settled first at the village of pulatana near Jurupa (Riverside), and later moved to sahatapa in the San Timoteo canyon near El Casco. They remained there until some time in the decade between 1850 and 1860 when the group was nearly exterminated by a smallpox epidemic." 30

Barrows, writing in the mid-1890's, recorded the following information about the Cahuilla in the San Bernardino vicinity:

"[Cahuilla] villages in the San Bernadino and San Jose valleys were broken up thirty years or so ago, and, although they still come to the vicinity of Redlands and Riverside in search of work, their camps in these places are no longer permanent homes. They were driven from the San Timoteo canyon in the forties by the ravages of small-pox, and the first reservation to be met now, as one rides eastward through the pass where they once held sway, is below Banning, at Potrero..."

Strong agreed with this statement in principle. He concludes the "occurrence of Cahuilla in the San Bernardino region as an historic intrusion, and eliminate them from the problem of original ownership in the territory under discussion." On Strong's Luiseño territory map, he wrote the following comment in the area just above the overall northern boundary, "probably Gabrielino, though occupied by Mountain Cahuilla in Mexican period." (Figure 4)<sup>33</sup> In Bean's study on the Wanakik (Pass Cahuilla), he found that the earliest definitive date of a Cahuilla

<sup>&</sup>lt;sup>28</sup> Kroeber 1907, p. 132-133.

<sup>&</sup>lt;sup>29</sup> Kroeber 1907, p. 133.

<sup>30</sup> Strong 1929, p. 7.

<sup>&</sup>lt;sup>31</sup> Barrows, David P. The Ethno-botany of the Coahuilla Indians of Southern California. University of Chicago Press, Chicago, 1900, p. 32-33.

<sup>&</sup>lt;sup>32</sup> Strong 1929, p. 7.

<sup>&</sup>lt;sup>33</sup> Strong 1929, p. 275.

presence in San Bernardino is 1820.<sup>34</sup> Two of the primary ethnographers who studied Cahuilla believe the movement of the Cahuilla into San Bernardino occurred in the mid-1800s. Therefore, it is a logical conclusion that if the Cahuilla had not moved into the San Bernardino area until historic times, they would not have been in the Project area before that because it is much farther west and the theory that the Project area was Cahuilla territory prior to the Luiseño presence fails.

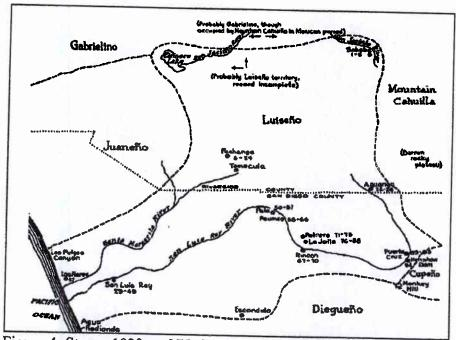


Figure 4: Strong 1929, p. 275. See note above northern boundary.

Further, ethnographic data collected by John P. Harrington confirms the Project area is within the ancestral boundaries of the Luiseño. An interview conducted with Vicente and Luisa Lugo of Soboba on July 12, 1934, resulted in the creation of a map of the Hemet/San Jacinto valley. Vicente Lugo was a Luiseño from "old" Pala who was a fluent speaker of Luiseño. He moved to Soboba in 1891. He married Luisa Leona, from Soboba, who spoke Luiseño, Cahuilla, the Serrano dialect of Soboba and the Serrano dialect of Morongo. Vicente provided the Luiseño names of villages and points of interest on the place name trip he took with John P. Harrington around the Soboba, San Jacinto and Hemet areas. The map created on this trip includes the entry: "Winchester = hunálmo." In 1937, Lugo was interviewed by Adam Castillo who also resided at Soboba and was assisting Harrington with aluminum disk sound recordings. Lugo again named places in the greater Hemet/San Jacinto valley and stated after providing

34 Bean, Lowell. The Wanakik Cahuilla. The Masterkey 34(3):111-119.

Harrington reel 119, frames 431-435.
 Harrington reel 119, frame 431.

<sup>&</sup>lt;sup>35</sup> John P. Harrington. The Field notes of John P. Harrington at the Smithsonian Institution, Volume 3, Southern California and Basin. Kraus International, microfilm edition reel 115, frame 264.

several names: "And that town over there, what is it called? Winchester, isn't it. That (hill) that rises over there is known as Hunáalmo, the one which looks down." He goes on to explain a feature near the hill that is part of the Luiseño Creation Account in which the *Chéexayam* (Chehxhay-yam), the Seven Sisters, ascended into the sky by climbing a rope that was let down for them called wáanawut (WAA-na-woot, the Milky Way). 39

According to linguistic information, the place Hunáalmo falls within Luiseño territory and is only 3.5 miles to the southwest. The name itself is clearly a Luiseño word as evidenced by its morphology. The root word, Hunáan means "lift" in Luiseño. Identifying Luiseño linguistic markers correspond to the root word. Also, the stress location of words in Luiseño is on the second syllable whereas in Cahuilla, stress is always on the first syllable. Not only does the linguistic analysis of the place name Hunáalmo illustrate it is a Luiseño place, but so does tribal cosmology for the area. Chéexayam Pomwáppivo (Cheh-xhay-yam Pom-WHAP-pee-voo) is located within Hunáalmo and is tied directly to the Luiseño Creation story, thereby solidly marking this region, including the Project area, as Luiseño.

### 2. Lack of Historic Context in the Project Study Area

The Tribe is concerned that very little historic information is provided for the Project, including the importance of sheep herding in the region. Sheep herding and shearing was a prominent activity in this region during the latter half of the 1800's and into the early 1900's. Several of Harrington's Luiseño consultants worked in the Winchester area and Pechanga elders recollect their parents and grandparents working as shepherds and shearers in this vicinity. This is an important part of local tribal history and an important economic activity in the area which should be addressed in the study.

For example, there is evidence of one of these sheep camps approximately to the south of the Project area, along State Route 79 which was originally a Native American trail but was later used as a herding route and is now a modern roadway. A sheep corral is depicted in CA-RIV-1418/H and named on the 1880 plat map for Township 5 south, Range 2 west, sections 33 and 34. However, the site records for this location do not reflect this particular activity and upon review of the site record, "a granite fence" was documented; according to the recording archaeologist, its use was unknown. The Historical Resources Evaluation Report (HRER)<sup>42</sup> produced for the SR79 Widening Project further documents the fence as potentially related to the sheep use in the area based upon several criteria; however, it is determined to be not eligible for

<sup>&</sup>lt;sup>38</sup> John P. Harrington Collection. Sound Recordings housed at the Smithsonian Institution. Recording 1532.

<sup>40</sup> Elliott, Eric. Luiseño dictionary revised edition; in prep

<sup>&</sup>lt;sup>41</sup> Vincent Ibanez, 1989. Interview conducted by Lowell Bean for the Diamond Valley reservoir project.
<sup>42</sup> Historical Resources Evaluation Report: Widen State Route 79 between Thompson Road and Domenigoni Parkway in the County of Riverside, California. District 8-RIV-79-KP R13.5/R25.6 (PM R8.4/R15.8) EA 08-464600. Caltrans, December 2008.

the National Register of Historic Places (NRHP) because it is similar to other rock walls in the area.

# 3. The Resources on the Project Site are Part of a Village Complex and Must be Assessed Collectively, not Individually, for Significance

An additional concern of the Tribe's is the conclusion that only a few of the activity areas within the Project boundaries are significant per CEQA. A major problem that the Tribe has observed over the last few decades is the shift in archaeological practices which look at cultural resources on an individual scale, on a project-by-project basis. This piecemeal assessment belies the fact that many of these sites are much larger complexes, and thus results in evaluations of the sites as being insignificant. Further, this kind of piecemeal approach seems contrary to the tenets of archaeology which supposedly strives for a holistic approach. Because of this approach, very little regional or settlement pattern research is conducted within the Riverside County area to connect the dots. This has resulted in the systematic destruction of villages and habitation areas.

The Tribe believes that the individual recordation of sites is an attempt to divide obvious complexes/large cultural areas into smaller portions in order to make a "not significant" determination under state law. While we understand that recordation of sites in this manner may assist archaeologists with the management of such sites and features, this methodology undermines the ability to offer a complete and thorough analysis of the Project impacts to cultural resources. The Tribe believes that dividing sites and features into separate "sites" necessarily takes away from the significance of the sites themselves because they are analyzed by only looking at the particulars of that site/feature while missing the relationship to the other sites/features in the vicinity as well as the topography, geography, plant resources and waterways. A particular feature may be part of a significant village or habitation area, but one would never know that if only the feature itself was analyzed. In addition, the Tribe believes this regional analysis would necessarily suggest that there is a high potential for subsurface resources to be found during grading or ground-disturbing activities for this Project.

According to the study, "Milling surfaces from the sites generally consist of milling slicks, with limited numbers of bedrock mortars and basin milling surfaces recorded." The destruction of milling resources is a common practice in western Riverside County, justified because they are so 'ubiquitous.' Scientific potential is measured by the number of artifacts found around the milling feature, not the feature itself. The Tribe views these important cultural features as part of the larger village complex which can aide in the analysis of that complex as well as the fact that they are the remains of the ancestors. If indiscriminate destruction of individual "sites" (i.e., individual features) is allowed to continue with little to no effort put forth by the Lead Agency or archaeologists to accommodate both the goals of preservation and development, the only remaining features of our villages that will remain will be small portions that have been chosen by archaeologists to be "saved" based only on a scientific assessment of

<sup>&</sup>lt;sup>43</sup> ASM 2007 study, pages 10-11

the site rather than the cultural significance attributed to it by the Tribe. This sort of methodology completely ignores the value of an individual feature/site's contribution to the entire habitation area and the cultural importance of these villages and habitation areas. The Tribe encourages archaeologists to not just look at the number of bedrock milling sites in the region and conclude that because there are so many they are insignificant. Rather, the Tribe asserts that archaeologists must look at how these features relate to each other and to the larger environment or landscape.

Kroeber<sup>44</sup> and Heizer<sup>45</sup> used ethnographic data to describe the Luiseño Indians' settlement pattern as consisting of permanent villages of 75 to 200 people located in proximity to reliable sources of water and within range of a variety of floral and faunal food resources, which were exploited from temporary camp locations surrounding the main village. It has also been suggested that, frequently, a number of communities would combine to celebrate important festivals, harvest cycles, and other ceremonial events, occasionally inviting distant, linguistically unrelated groups. Expanding on Kroeber and Heizer's general description, True and Waugh<sup>46</sup> described Luiseño settlement patterns as;

The bipolar settlement pattern of the San Luis Rey was represented by relatively permanent and stable villages (both winter and summer), inhabited by several groups exploiting well-established territories and resources that were defended against trespass (we follow Flannery [1976:164] in using "village as a generic term for any small permanent community"), they saw this as a result of a reasonably long process of adaptation during which several strategic changes take place in settlement location patterns and in procedures for collecting resources. These strategic changes included a "trend toward the congregation of people along the major tributaries, with each tributary and its immediate environs occupied and exploited by a family-based kin group of some kind.

Of great importance to the Luiseño people is how this looks on the landscape. For example, during his visit to Luiseño settlements in the La Jolla region in 1901, Merriam noted that "in many cases the Indians have great masses of tuna, 10-20 feet high, about or near their adobe houses" which "are not near together but scattered about, usually 1/8 or 1/4 of a mile apart and on a cleared place surrounded by chaparral." Luiseño settlement patterns have also been described ethnographically by Sparkman and Strong as sedentary and territorial, with the

Robert F. Heizer and M.A. Whipple 1951. The California Indians. University of California Press, Berkeley.
 True and Waugh 1982, p. 35

<sup>48</sup> Sparkman, Philip Stedman, *The Culture of the Luiseño Indians*. University of California Publications in American Archaeology and Ethnology 1908, 8(4).

<sup>&</sup>lt;sup>44</sup> Alfred. L. Kroeber 1925. *Handbook of the Indians of California*. Bulletin 78, Bureau of American Ethnology, Government Printing Office, Washington D.C.

Merriam, C. Hart. Studies of California Indians. The Staff of the Department of Anthropology of the University of California, eds. Berkeley: University of California Press. 1955

extended families residing in villages with individual living areas separated anywhere from 1/4 of a mile to 1/2 a mile apart. The proposal that a village foot print covers an expansive area, with each family having its own milling feature is supported by Bean when he argues that "homes were located some distance apart to provide privacy for families, if terrain permitted."50 Bean and Smith also suggest that "a village might occupy three to five square miles."51 While Oxendine's 52 dissertation is often cited when discussing late prehistoric village attributes and locations, little has been done to expand on her definition of a village foot print. The idea that villages could cover an expansive area is supported by True et al. Here, True et al. Here, True et al. 53 suggest that the larger outcrops containing multiple milling features are community milling areas and that each group or family within the community had its own specific milling boulder. In other words "each group then had its milling area and each family woman had her mortar or group of milling elements." To support this claim, True et al. gives the following example: The milling stones located at Silver Crest (Palomar Mountain State Park) belonging to the adjacent Pauma Village were identified by Max Peters as the property of a specific family. Each family had its own "place" and each mortar hole belonged to a particular "lady." "If the pattern at Molpa in protohistoric times followed that of the adjacent Pauma Village, it is likely that these "holes" were passed down from mother to daughter and were used until they became too deep to be functional." 54 Thus there is support for the Tribe's assertion that each milling feature signifies an integral portion of the much larger village present at the site.

While habitation/village sites are often identified, the necessary scientific and archival research needed to produce a thorough archaeological report is not taken. The practice of recording isolated features and artifacts which results in a "negative finding" is slowly destroying larger cultural sites that could have been identified as a significant complex. This lack of context results in destruction of the individual sites, and not only of our cultural heritage, but that of the greater community and the overall history of California.

In addition, by piece-mealing projects, archaeologists are not necessarily saving the correct portions of the complexes and villages, but only the portions they deem to have scientific value. By using this methodology, we as a society are likely missing the most essential pieces of the puzzle and, most importantly, ignoring the cultural value that these sites holds for the region's native peoples. True and Waugh<sup>55</sup> pointed out that the Luiseño Mission Indians were

<sup>50</sup> Bean, Lowell J. Mukat's People: The Cahuilla Indians of Southern California. University of California Press, Berkeley, 1972, p. 71

<sup>52</sup> Oxendine, Joan. The Luiseño Village During the Late Prehistoric Era. Ph.D. Dissertation, University of California, Riverside, 1983

54 Ibid 1974 p. 43

<sup>&</sup>lt;sup>49</sup> Strong, William D. Aboriginal Society in Southern California. University of California Publications in American Archaeology and Ethnology 26, 1929

<sup>&</sup>lt;sup>51</sup> Bean, Lowell J. and Charles R. Smith. Serrano: In Handbook of North American Indians, Volume, 8, California, edited by Robert Heizer, Smithsonian Institution, Washington D.C., p. 43.

<sup>&</sup>lt;sup>53</sup> True et al 1974 p. 43

True, D. L. and George Waugh. Proposed Settlement Shifts during San Luis Rey Times: Northern San Diego County, California. *Journal of California and Great Basin Anthropology* 1982, 4(2):34-54.

resourceful with an almost innate ability to adapt to changing circumstances. They argue that either pre-contact or post-contact San Luis Rey Luiseño people had demonstrated a high degree of adaptable behavior as they consolidated to form more complex systems, placing their villages in locations that are situated near the most reliable regional water supplies. True and Waugh proposed that this could only occur within a social matrix capable of sustaining the mosaic of productive, ritual, and social relationships inherent to "village" organizations. In other words, the Luiseño people had developed a very complex sense of community and permanent Settlement Pattern: it was embedded in their Social History.

Based on these concerns, the Tribe requests that the 2007 study be updated to include a revised analysis of the Project area in light of the above presented information. Without revision, the study is inadequate and misleading and will not support the findings necessary under CEQA to approve a final Environmental Impact Report. We urge the County to avoid last minute issues with the environmental assessment of this Project and revise the study to address the issues raised herein.

#### PROJECT IMPACTS TO CULTURAL RESOURCES

The proposed Project is located in a highly sensitive region of Luiseño territory and the Tribe believes that the possibility for recovering subsurface resources during ground-disturbing activities is high. The Tribe has over thirty-five (35) years of experience in working with various types of construction projects throughout its territory. The combination of this knowledge and experience, along with the knowledge of the culturally-sensitive areas and oral tradition, is what the Tribe relies on to make fairly accurate predictions regarding the likelihood of subsurface resources in a particular location.

The Tribe is very concerned that the proposed development will directly and indirectly impact the significant and important resources located within and adjacent to the Project. As discussed above, the Project contains a portion of a very large complex of villages. The Tribe understands that the present discussion with the Applicant includes avoidance and preservation of the known cultural sites. We request to review the design and engineering plans with the County and the Applicant and discuss this further so we can have clarification of what will and will not be avoided and preserved. Additionally, the Tribe knows that subsurface resources will be identified during grading. As such, we would also like to review the mitigation proposed by the County to ensure that there will be appropriate provisions for unidentified resources (inadvertent finds). We understand that one of the issues facing the Applicant is the placement of a fire access road for the Project. Unfortunately, the proposed alignment of the road will destroy a significant site, which includes rock art. We urge the County Fire Department to meet with us so that we can discuss the significance of the area and look for alternative routes for fire access through the center of the Project.

The Tribe has seen unintended impacts occur to cultural resources throughout our territory such as graffiti, intentionally and unintentionally set fires and other nuisances created by community members who are unaware of the importance of the Tribes ancestors' belongings – and looting and pot-hunting by those who do know the importance of these resources. We request to work with the County and the Applicant in order to mitigate any future impacts the proposed Project may have on the *tóota yixélval* and other cultural resources. A key component to this process is identifying future preservation methods to avoid unintentional impacts to these preserved resources and we must ensure these resources are protected now and into the future.

## REQUESTED TRIBAL INVOLVEMENT AND MITIGATION

The proposed Project is on land that is within the traditional territory of the Pechanga Band of Luiseño Indians. The Pechanga Band is not opposed to this Project. The Tribe's primary concerns stem from the Project's proposed impacts on Native American cultural resources. The Tribe is concerned about both the protection of unique and irreplaceable cultural resources, such as Luiseño village sites, sacred sites and archaeological items which will be displaced by ground disturbing work on the Project, and on the proper and lawful treatment of cultural items, Native American human remains and sacred items likely to be discovered in the course of the work.

The Tribe requests to continue its involvement and participation with the County of Riverside in assuring that an adequate environmental assessment is completed, and in developing all monitoring and mitigation plans and measures for the duration of the Project. In addition, should the Project ultimately be approved and grading occurs knowing that sensitive cultural resources will be identified, it is the position of the Pechanga Tribe that Pechanga tribal monitors be required to be present during all ground-disturbing activities conducted in connection with the Project, including any additional archaeological excavations performed.

Based on the cultural sensitivity of the area, we know resources will be impacted. Additionally, we know that there are subsurface resources which have not yet been identified and which will be uncovered during ground-disturbing activities. The CEQA Guidelines state that lead agencies should make provisions for inadvertent discoveries of cultural resources (CEQA Guidelines §15064.5). As such, it is the position of the Pechanga Tribe that an agreement specifying appropriate treatment of inadvertent discoveries of cultural resources be executed between the Project Applicant/Developer and the Pechanga Tribe.

The Tribe believes that adequate cultural resources assessments and management must always include a component which addresses inadvertent discoveries. Every major State and Federal law dealing with cultural resources includes provisions addressing inadvertent discoveries (See e.g.: CEQA (Cal. Pub. Resources Code §21083.2(i); 14 CCR §1506a.5(f)); Section 106 (36 CFR §800.13); NAGPRA (43 CFR §10.4). Moreover, most state and federal agencies have guidelines or provisions for addressing inadvertent discoveries (See e.g.: FHWA,

Section 4(f) Regulations - 771.135(g); CALTRANS, Standard Environmental Reference - 5-10.2 and 5-10.3). Because of the extensive presence of the Tribe's ancestors within the Project area, it is not unreasonable to expect to find vestiges of that presence. Such cultural resources and artifacts are significant to the Tribe as they are reminders of their ancestors. Moreover, the Tribe is expected to protect and assure that all cultural sites of its ancestors are appropriately treated in a respectful manner. Therefore, as noted previously, it is crucial to adequately address the potential for inadvertent discoveries.

Further, the Pechanga Tribe believes that if human remains are discovered, State law would apply and the mitigation measures for the permit must account for this. According to the California Public Resources Code, § 5097.98, if Native American human remains are discovered, the Native American Heritage Commission must name a "most likely descendant," who shall be consulted as to the appropriate disposition of the remains. Given the Project's location in Pechanga territory, the Pechanga Tribe intends to assert its right pursuant to California law with regard to any remains or items discovered in the course of this Project.

The Tribe reserves the right to fully participate in the environmental review process, as well as to provide further comment on the Project's impacts to cultural resources and potential mitigation for such impacts. Further, the Tribe reserves the right to participate in the regulatory process and provide comment on issues pertaining to the regulatory process and Project approval. As the Project moves forward, we request that the County continue to meet with the Tribe to discuss avoidance and preservation methods of known sites and necessary and appropriate mitigation for unknown resources.

The Pechanga Tribe looks forward to working together with the County of Riverside in protecting the invaluable Pechanga cultural resources found in the Project area. Please contact the Pechanga Office of the General Counsel at (951) 770-6179 once you have had a chance to review these comments so that we might address the issues concerning the mitigation language. Thank you.

KINE

Mark Macarro Tribal Chairman

Cc Pechanga Office of the General Counsel Pechanga Cultural Resources Department Matt Straite, Project Planner



October 1, 2014

Sent via Fed X and Regular Mail

Four Seasons HOA C/O Euclid Property Management 195 N. Euclid Ave Suite 100 Upland, CA 91786

Four Seasons HOA 237 Four Seasons Blvd. Hemet, CA 92545

Heartland MSK P.O. Box 300489 Escondido, CA 92030

City of Hemet C/O Jorge Biagioni 445 E. Florida Ave Hemet, CA 92543

Re: lots "G" and "H" as identified on the recorded Tract No. 30333 (Document No. 2001-560364). Reinhardt Canyon Flood Control Channel

Dear Addressees,

I am currently processing tentative tract map number 36337 in the County of Riverside on behalf of Reinhardt Canyon LLC and the Lansing Company.

The project consists of approximately 341 lots, age restricted for those 55 and over and all single stories.

When the Four Seasons development was approved it was conditioned to construct a flood control channel to receive the upstream flows from Reinhardt Canyon. That channel has been constructed and is described above.

As part of our project we will be required to further mitigate flooding in Reinhardt Canyon by capturing upstream flows and directed into the channel.

We are able to return the flows to the current existing condition without tying into the channel but that would not mitigate the down stream flooding we are hoping to cure.

There seems to be some ambiguity as to who currently owns the channel. Our processing with the county requires us to seek the permission of the owner of the channel, to connect to it as intended.

Current county records indicate that the channel is owned by Heartland MSK. However, in a recent conversation with the city of Hemet Engineering Director (Jorge Biagioni) he indicated that the city is the current owner of the channel.

The purpose of this letter is two fold; first to confirm the ownership of the channel and second to request the appropriate permission to connect to it as intended.

At the appropriate time we will present the requisite engineering documents indicating the manner and method of tying into the channel along with the concurrence of Riverside Flood Control as to that manner and method.

Please confirm if you are the owner of said channel and if so, your willingness to work with us to tie into the channel as envisioned in the Heartland/Four Seasons Specific Plan and EIR.

I thank you in advance for your prompt reply.

Sincerely,

Michael S. Nagga Project Manager

Cc: Matt Straite

**County of Riverside Planning Department** 

**Everett Duckworth**Riverside County Flood Control

Chris Morgan
United Engineering Group

## COUNTY OF RIVERSIDE

TRANSPORTATION AND LAND MANAGEMENT AGENCY

# Planning Department Ron Goldman Planning Director

## APPLICATION FOR SUBDIVISION AND DEVELOPMENT

	4		0111#	PCAAL MIL
CHECK ONE AS A	APPROPRIATE:		Set 11#	CC006094
TRACT MAP REVISED MAF PARCEL MAP	P REVI	OR CHANGE ERSION TO A NOMENT TO	CREAGE   VES	STING MAP PIRED RECORDABLE MA
CASE NUMBER:			DATE SUBMITTED:	,
Applicant's Name:	Reinhart Canyon Associates	s, LLC	E-Mail: cmorgan@un	itedeng.com
Mailing Address: _	8800 N. Gainey Center Dr	ive, Suite 255		
	Scottsdale	Street AZ	85258	
Daytime Phone No: Engineer/Represen	(909) 466-9240 x2 tative's Name: United Eng		No: (909 ) 989-84	cmorgan@unitedeng.com
Mailing Address: _	3595 Inland Empire Blvd, St Ontario	street CA	91764	
	City	State	ZIP	
Daytime Phone No:	(909 ) 466-9240 x2	Fax	No: (909) 989-84	01
	ame: Reinhart Canyon Ass		E-Mail:	
Mailing Address:	8800 N. Gainey Center Dr.,		r'h phil	
	Scottsdale	Street AZ	85258	
Daytime Phone No:	City 609-1200	State Fax	No: ( <sup>480</sup> ) 609-11	30
above, attach a sep	is have an ownership into arate sheet that reference one numbers of those periodication.	es the applicati	on case number and	lists the names, mailing
The Planning Depa identified above as assigned agent.	rtment will primarily directive Applicant. The Appl	icant may be	the property owner,	pplication to the person representative, or other

Riverside Office · 4080 Lemon Street, 9th Floor P.O. Box 1409, Riverside, California 92502-1409 (951) 955-3200 · Fax (951) 955-3157

Desert Office · 38686 El Cerrito Road Palm Desert, California 92211 (760) 863-8277 · Fax (760) 863-7555

## APPLICATION FOR SUBDIVISION AND DEVELOPMENT

Proposal (describe project, indicate the number of subdivision, whether the project is a Vesting Map or	proposed lots/parcels, units, and the schedule of the Planned Residential Development (PRD):
This project consists of 340 lots on 361+ acres with an a	
be dedicated as open space and/or used for drainage pu	irposes.
Related cases filed in conjunction with this request:	
None	
	3
Is there a previous development application filed on	the same site: Yes ☐ No ✓
If yes, provide Case No(s).	(Parcel Map, Zone Change, etc.)
E.A. No. (if known)	E.I.R. No. (if applicable):
Have any special studies or reports, such as a tr geological or geotechnical reports, been prepared fo	raffic study, biological report, archaeological report, r the subject property? Yes ✓ No ☐
If yes, indicate the type of report(s) and provide a co	ру:
s water service available at the project site: Yes 🗸	No 🗌
f "No," how far must the water line(s) be extended to	provide service? (No. of feet/miles)
s sewer service available at the site? Yes \( \subseteq \) No	
f "No," how far must the sewer line(s) be extended to	provide service? (No. of feet/miles) 2,640'/ .5 mile
Will the proposal eventually require landscaping eith common area improvements? Yes ✓ No	ner on-site or as part of a road improvement or other
Will the proposal result in cut or fill slopes steeper th	an 2.1 or higher than 10 feet? Yes ☑ No ☐
How much grading is proposed for the project site?	
Estimated amount of cut = cubic yards: $1,645,400 \text{ C}$ .	Υ.
Estimated amount of fill = cubic yards _1,832,900 C.Y	
Does the project need to import or export dirt? Yes [	✓ No □
mport Export	Neither

#### NOTICE OF PUBLIC HEARING

A PUBLIC HEARING has been scheduled, pursuant to Riverside County Land Use Ordinance No. 348, before the Riverside County Planning Commission to consider the project shown below:

CHANGE OF ZONE NO. 07839 and TENTATIVE TRACT MAP NO. 36337 – Applicant: Reinhart Canyon Assc LLC – Engineer/Representative: United Engineering Group – Third/Third Supervisorial District - Hemet-San Jacinto Zoning District - San Jacinto Valley Area Plan: Community Development: Low Density Residential (CD-LDR) (1/2 Acre Minimum), Rural: Rural Mountainous (R:RM) (10 Acre Minimum), Community Development: High Density Residential (CD:HDR) (8-14 DU/AC) – Location: Northerly of Parry Drive, southerly of Jelanie Lane and westerly of California Avenue – 176.62 Gross Acres - Zoning: Controlled Development Areas (W-2) - REQUEST: The Change of Zone is proposing to change the properties zoning on the site from Controlled Development Areas (W-2) zoning to Planned Residential (R-4) zoning. The Map proposes a Schedule A subdivision of 176.62 acres into 332 residential lots with a minimum lot size of 3500 square feet and 29 lettered lots. (Quasi-Judicial)

TIME OF HEARING:

9:00 A.M. or as soon as possible thereafter.

DATE OF HEARING:

OCTOBER 29, 2014

PLACE OF HEARING:

COUNTY ADMINISTRATIVE CENTER
1ST FLOOR, BOARD CHAMBERS

4080 LEMON STREET RIVERSIDE, CA 92501

For further information regarding this project, please contact project planner, Matt Straite at (951) 955-8631 or e-mail <a href="mailto:mstraite@rctlma.org">mstraite@rctlma.org</a>, or go to the County Planning Department's Planning Commission agenda web page at <a href="http://planning.rctlma.org/PublicHearings.aspx">http://planning.rctlma.org/PublicHearings.aspx</a>.

The Riverside County Planning Department has determined that although the proposed project could have a significant effect on the environment, NO ENVIRONMENTAL DOCUMENTATION IS REQUIRED AT THIS TIME because (a) all potentially significant effects of the proposed project have been adequately analyzed in an earlier EIR or Negative Declaration pursuant to applicable legal standards, (b) all potentially significant effects of the proposed project have been avoided or mitigated pursuant to that earlier EIR or Negative Declaration, (c) the proposed project will not result in any new significant environmental effects not identified in the earlier EIR or Negative Declaration, (d) the proposed project will not substantially increase the severity of the environmental effects identified in the earlier EIR or Negative Declaration, (e) no considerably different mitigation measures have been identified and (f) no mitigation measures found infeasible have become feasible. The Planning Commission will consider the proposed application at the public hearing.

The case file for the proposed project may be viewed Monday through Friday, from 8:00 A.M. to 5:00 P.M. at the Planning Department office, located at 4080 Lemon St. 12th Floor, Riverside, CA 92501.

Any person wishing to comment on the proposed project may do so in writing between the date of this notice and the public hearing; or, may appear and be heard at the time and place noted above. All comments received prior to the public hearing will be submitted to the Planning Commission, and the Planning Commission will consider such comments, in addition to any oral testimony, before making a decision on the proposed project.

If this project is challenged in court, the issues may be limited to those raised at the public hearing, described in this notice, or in written correspondence delivered to the Planning Commission at, or prior to, the public hearing. Be advised that as a result of public hearings and comment, the Planning Commission may amend, in whole or in part, the proposed project. Accordingly, the designations, development standards, design or improvements, or any properties or lands within the boundaries of the proposed project, may be changed in a way other than specifically proposed.

Please send all written correspondence to:

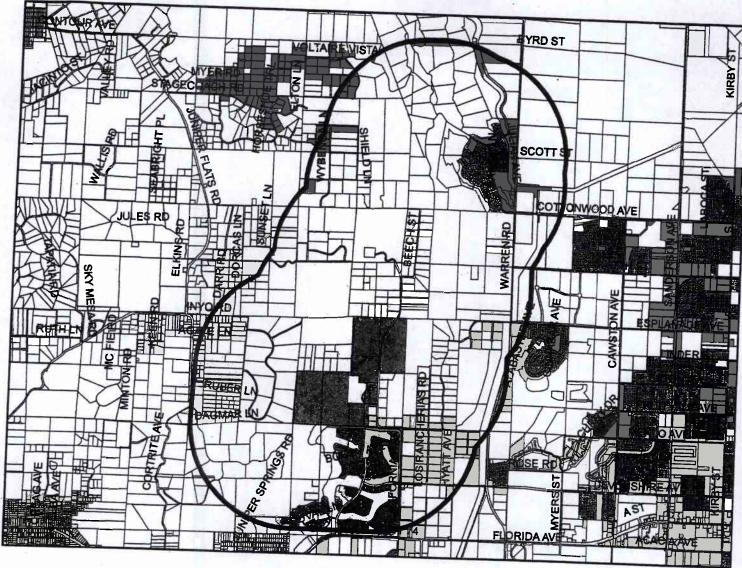
RIVERSIDE COUNTY PLANNING DEPARTMENT Attn: Matt Straite

# PROPERTY OWNERS CERTIFICATION FORM

I, VINNIE NGUYEN certify that on 10/3/2014	
The attached property owners list was prepared by Riverside County GIS	
APN (s) or case numbersTR36337	_For
Company or Individual's Name Planning Department	
Distance buffered 5000	
Pursuant to application requirements furnished by the Riverside County Planning Departs	ment,
Said list is a complete and true compilation of the owners of the subject property and all	
property owners within 600 feet of the property involved, or if that area yields less that	n 25
different owners, all property owners within a notification area expanded to yield a minimum	m of
25 different owners, to a maximum notification area of 2,400 feet from the project bounds	ries,
based upon the latest equalized assessment rolls. If the project is a subdivision with ident	ified
off-site access/improvements, said list includes a complete and true compilation of the names	and
mailing addresses of the owners of all property that is adjacent to the proposed off	-site
improvement/alignment.	
I further certify that the information filed is true and correct to the best of my knowledge	e. I
understand that incorrect or incomplete information may be grounds for rejection or denial or	f the
application.	
NAME:Vinnie Nguyen	
TITLE GIS Analyst	
ADDRESS: 4080 Lemon Street 2 <sup>nd</sup> Floor	
Riverside, Ca. 92502	18
TELEPHONE NUMBER (8 a.m. – 5 p.m.): (951) 955-8158	

deduct of ?

# TR36337 (5000 feet buffer)



#### **Selected Parcels**

455-540-018 432-170-010 432-140-011 429-120-008 455-400-038 455-520-013	455-600-015 455-080-018 455-510-041 455-400-081 432-071-010 455-610-011 432-140-009 455-230-039 455-470-066 455-390-076	455-580-040 429-090-002 455-480-011 455-410-026 455-410-040 455-460-065 455-390-092 455-380-065 455-380-047	455-410-081 455-540-065 455-390-065 432-081-006 455-460-052 455-090-053 455-410-015 455-390-052 455-590-012 455-600-016	455-450-083 429-260-013 455-390-067 455-610-037 455-060-033 455-430-020 455-450-035 429-260-023 455-400-026 432-081-008	455-420-038 455-540-067 455-390-004 432-170-014 455-400-079 455-400-028 455-510-005 455-540-002 455-450-015 432-160-012	455-390-023 455-540-044 455-530-010 455-450-038 455-410-033 432-060-016 455-540-026 455-510-038 455-390-055 455-430-038	455-400-016 455-410-050 455-390-038 455-380-021 455-291-022 455-410-025 432-071-001 432-082-002 432-084-010	432-160-010 455-170-002 455-400-060 455-450-084 455-291-023 455-450-045 455-430-040 455-470-017 455-380-001 455-420-063	455-520-014 455-580-050 455-380-020 455-060-001 432-170-011 432-140-010 455-520-023 455-460-037 455-580-064

#### First 120 parcels shown



Maps and data are to be used for reference purposes only. Map features are approximate, and are not necessarily accurate to surveying or engineering standards. The County of Riverside makes no warranty or guarantee as to the content (the source is often third party), accuracy, timeliness, or completeness of any of the data provided, and assumes no legal responsibility for the information contained on this map. Any use of this product with respect to accuracy and precision shall be the sole responsibility of the user.

ATTN: John Guerin Airport Land Use Commission Mail Stop 1676 \ 083

ATTN: Jon Vasquez
Building & Safety Department,
Riverside County
Mail Stop 2715

ATTN: Senior Public Health Engineer Environmental Health, Riverside County Mail Stop 3320

ATTN: David Jones Geologist Mail Stop 1070

ATTN: General Manager Hemet-Ryan Airport 4710 W. Stetson Ave. Hemet, CA 92545

ATTN: Executive Officer
Reg. Water Quality Control Board #8
Santa Ana
3737 Main St., Suite 500
Riverside, CA 92501-3348

ATTN: Stanley Sniff, Sheriff Sheriff's Department, Riverside County Mail Stop 1450

Verizon Engineering 9 South 4th St., Redlands, CA 92373

> Shoron Due ber 585 Parnevik Homet CA 92545

Anna Hover Pechanga Po Box 2183 Temecula CA 92593 ATTN: Leslie Mouriquand Archaeologist Mail Stop 4035

ATTN: Elizabeth Lovsted
Eastern Municipal Water District
2270 Trumble Rd.
P.O. Box 8300
Perris, CA 92570

ATTN: Carolyn Syms Luna Environmental Programs Dept., Riverside County Mail Stop 2715

Growth Managment, U.S. Postal Service P.O. Box 19001 San Bernardino, CA 92423

ATTN: John Petty c/o Mary Stark, Planning Commission Secretary Planning Commission, Riverside County Mail Stop 1070

ATTN: Marc Brewer Regional Parks & Open Space District Riverside County 4600 Crestmore Rd., MS2970 Riverside, CA 92509-6858

Southern California Edison 2244 Walnut Grove Ave., Rm 312 P.O. Box 600 Rosemead, CA 91770

Waste Resources Management, Riverside County Mail Stop 5950

> Kalhy Smigun 24515 California Ave #100 Hemet CA 92545

3rd Supervisor District
Jeff Stone, Supervisor
Board of Supervisors, Riverside County
Mail Stop 1003

ATTN: Teresa Roblero
Mail Location: 8031
Engineering Department,
Southern California Gas Company
1981 W. Lugonia Ave.
Redlands, CA 92374-9796

ATTN: Waren D. Williams Flood Control District, Riverside County Mail Stop 2990

Hemet Unified School District 2350 W. Latham Ave. Hemet, CA 92545-3654

ATTN: Planning Manager Planning Department, City of Hemet 445 E. Florida Ave. Hemet, CA 92543

ATTN: Steve Diaz Riverside County Fire Department Mail Stop 5036

ATTN: County Surveyor Transportation Department, Riverside County Mail Stop 1080

> Four Seasons (Gene Hike) 8405 Singh Ct. Hemet, CA 92545

Cash Hovivian
35051 Tres Cerritos Ave.
Honet CA 92545

ASMT: 455400073, APN: 455400073 HITESH MOVALIA, ETAL 2606 BLAZE TR DIAMOND BAR CA 91765

ASMT: 455400074, APN: 455400074 FIELD GOAL ENTERPRISES INC 25920 IRIS AV NO 13A 26B RANCHO BELAGO CA 92551

ASMT: 455400075, APN: 455400075 TEDDY NICHOLS 212 PRADO DR HEMET, CA. 92545

ASMT: 455400076, APN: 455400076 MORAD MOUSSA 210 PRADO DR HEMET, CA. 92545

ASMT: 455400077, APN: 455400077 RYAN KLEIN 30931 AVENIDA BUENA SUERTE TEMECULA CA 92591

ASMT: 455400078, APN: 455400078 AURORA GONZALEZ, ETAL 200 PRADO DR HEMET, CA. 92545

ASMT: 455400079, APN: 455400079 AMARILIS LOPEZ PAGAN 190 PRADO DR HEMET, CA. 92545 ASMT: 455400080, APN: 455400080 LAUREN BEYER, ETAL 188 PRADO DR HEMET, CA. 92545

ASMT: 455400081, APN: 455400081 ALFRED LLAMAS 180 PRADO DR HEMET, CA. 92545

ASMT: 455400082, APN: 455400082 LEANNE WADE, ETAL 11320 MEADOW VIEW RD EL CAJON CA 92020

ASMT: 455400083, APN: 455400083 MARIA MEJIA, ETAL 176 PRADO DR HEMET, CA. 92545

ASMT: 455400084, APN: 455400084 JHASKA 100 WILSHIRE BLV NO 950 SANTA MONICA CA 90401

ASMT: 455400085, APN: 455400085 LISA ABSHER 172 PRADO DR HEMET, CA. 92545

ASMT: 455400086, APN: 455400086 LILI ZOU, ETAL 11467 CREEKSTONE LN SAN DIEGO CA 92128

ASMT: 455470077, APN: 455470077 BARBARA WALLACE, ETAL C/O WALLACE TRUST 8235 FALDO AVE HEMET, CA. 92545

ASMT: 455470078, APN: 455470078 BRENDA BILLSON, ETAL 8225 FALDO AVE HEMET, CA. 92545

ASMT: 455470079, APN: 455470079 ROSEMARY GARRISON, ETAL 8215 FALDO AVE HEMET, CA. 92545

ASMT: 455470080, APN: 455470080 KATHY BROWN 8195 FALDO AVE HEMET, CA. 92545

ASMT: 455470081, APN: 455470081 CAROL RACE, ETAL 8175 FALDO AVE HEMET, CA. 92545

ASMT: 455470082, APN: 455470082 BARBARA COZORT, ETAL 8155 FALDO AVE HEMET, CA. 92545

ASMT: 455470083, APN: 455470083 KATHY SITTER, ETAL 8135 FALDO AVE HEMET, CA. 92545

ASMT: 455470084, APN: 455470084 CAROLYN SEITZ 5650 RAMARA AVE WOODLAND HILLS CA 91367

ASMT: 455470085, APN: 455470085 CYNTHIA ELLINGWORTH, ETAL 8105 FALDO AVE HEMET, CA. 92545

ASMT: 455470086, APN: 455470086 BARBARA REMENAR, ETAL 8095 FALDO AVE HEMET, CA. 92545

ASMT: 455480001, APN: 455480001 MARILYN RHYNE, ETAL 8255 BOGEY AVE HEMET, CA. 92545

ASMT: 455480002, APN: 455480002 MARILYN FIELDS, ETAL 8245 BOGEY AVE HEMET, CA. 92545

ASMT: 455480003, APN: 455480003 RUTH STIPP, ETAL 8235 BOGEY AVE HEMET, CA. 92545

ASMT: 455480004, APN: 455480004 DEBORAL NALUAI, ETAL 8225 BOGEY AVE HEMET, CA. 92545

ASMT: 427210013, APN: 427210013 M TAYLOR, ETAL 9786 CRESTVIEW CIR VILLA PARK CA 92861

ASMT: 427210016, APN: 427210016 CHERI KELLEY, ETAL 38400 VOLTAIRE VISTA NUEVO, CA. 92567

ASMT: 427210021, APN: 427210021 KENNETH KELLEY 34835 VOLTAIRE VISTA NUEVO, CA. 92567

ASMT: 427210022, APN: 427210022 CHERI KELLEY, ETAL 34515 VOLTAIRE VISTA NUEVO, CA. 92567

ASMT: 427210045, APN: 427210045 NINA LAUREL, ETAL P O BOX 920 NUEVO CA 92567

ASMT: 427210047, APN: 427210047 MICHAEL BURKS 21805 TWIN CANYON DR NUEVO, CA. 92567

ASMT: 427210049, APN: 427210049 JURGEN KASE 21985 TWIN CANYON DR NUEVO, CA. 92567 ASMT: 427210054, APN: 427210054 WESTERN RIVERSIDE CO REGIONAL CONS AI C/O DEPT OF FAC MGT 3133MISSION INN AVE RIVERSIDE CA 92507

ASMT: 427210061, APN: 427210061 GLENDA DRAKE, ETAL P O BOX 108 NUEVO CA 92567

ASMT: 427210069, APN: 427210069 JOHN LYNCH, ETAL 34420 SUGARLOAF LN NUEVO, CA. 92567

ASMT: 427210070, APN: 427210070 STACEY LYNCH PARKER, ETAL 34425 PARKER RANCH DR NUEVO CA 92567

ASMT: 429090002, APN: 429090002 ALBERTO ALVARADO 34300 STAGECOACH RD NUEVO, CA. 92567

ASMT: 429090005, APN: 429090005 M POLLEY 870 MORNINGSIDE DR G203 FULLERTON CA 92835

ASMT: 429090019, APN: 429090019 DONALD COUGHLIN 22383 COUGHLIN CT NUEVO CA 92567 ASMT: 429090026, APN: 429090026 JOSEPH GALLEGOS

115 ELLIS LN FALLBROOK CA 92028

ASMT: 429120001, APN: 429120001 HADLEY HOLDINGS C/O SCOTT C HADLEY 31902 AVENIDA EVITA

SAN JUAN CAPISTRANO CA 92675

ASMT: 429090028, APN: 429090028

DIXIE ABBEY, ETAL 22385 WYBENGA LN NUEVO, CA. 92567

ASMT: 429120004, APN: 429120004 VICTORIA CASSAR

362 10TH ST FORTUNA CA 95540

ASMT: 429090030, APN: 429090030

JOSE ASTORGA, ETAL **34475 LIAN LN** NUEVO, CA. 92567

ASMT: 429120005, APN: 429120005

NYDIA BRIONES, ETAL 34510 STAGE COACH RD NUEVO, CA. 92567

ASMT: 429090031, APN: 429090031

AMANDA MORRIS, ETAL 22330 WYBENGA LN NUEVO, CA. 92567

ASMT: 429120008, APN: 429120008

ANNE GORAL

C/O WILLIAM GORAL 637 LOS ALTOS

REDLANDS CA 92373

ASMT: 429090032, APN: 429090032

TINA BURKS, ETAL 22390 WYBENGA LN **NUEVO CA 92567** 

ASMT: 429120018, APN: 429120018

E DEFOREST, ETAL

C/O E STEPHEN DEFOREST

1248 BRYCE WAY

VENTURA CA 93003

ASMT: 429090033, APN: 429090033

DONNA KIRKPATRICK, ETAL

22450 WYBENGA LN **NUEVO CA 92567** 

ASMT: 429120029, APN: 429120029

CHARLOTTE SAVAGE, ETAL

123 JAYCEE DR

ST GEORGE UT 84770

ASMT: 429090034, APN: 429090034

CHRISTINE UPTON, ETAL 34150 STAGECOACH RD

NUEVO, CA. 92567

ASMT: 429120030, APN: 429120030

INLAND VENTURES LTD 24726 MORNING GLORY DR MORENO VALLEY CA 92553 ASMT: 429120032, APN: 429120032

GAYLE SEDER, ETAL 22626 WYBENGA LN NUEVO CA 92567 ASMT: 429200023, APN: 429200023 CAROLE MAUEL, ETAL

CAROLE MAUEL, ETAL 16385 GAMBLE AVE RIVERSIDE CA 92508

ASMT: 429120037, APN: 429120037

SALVADOR BRIONES 34510 STAGECOACH RD NUEVO CA 92567 ASMT: 429260006, APN: 429260006

SANA ZORA, ETAL 11575 SWAN LAKE DR SAN DIEGO CA 92131

ASMT: 429120039, APN: 429120039

SALVADOR BRIONES 22405 MARKHAM ST PERRIS CA 92570 ASMT: 429260009, APN: 429260009 LUCCHESI IRENE I ESTATE OF, ETAL

P O BOX 657 NUEVO CA 92567

ASMT: 429120040, APN: 429120040

DONNA CROWE, ETAL 18740 COLLIER AVE LAKE ELSINORE CA 92530 ASMT: 429260011, APN: 429260011

ALYSON VREELAND, ETAL

9121 ALOHA DR

**HUNTINGTON BEACH CA 92646** 

ASMT: 429130007, APN: 429130007

FBJ INC, ETAL
C/O FBJ INC
1030 N FAIRFAX AVE
WEST HOLLYWOOD CA 90046

ASMT: 429260013, APN: 429260013

DOLORES BRUNO, ETAL

P O BOX 2055

HOMELAND CA 92548

ASMT: 429200021, APN: 429200021

ROBERT BENIGNI, ETAL

P O BOX 2115 COVINA CA 91722 ASMT: 429260014, APN: 429260014

LARA BRISCO, ETAL 9412 GORDON AVE LA HABRA CA 90631

ASMT: 429200022, APN: 429200022

NADA BENIGNI, ETAL

P O BOX 79


**NUEVO CA 92567** 

ASMT: 429260020, APN: 429260020

BRENDA MCCOMAS, ETAL

33608 CIRCLE 5 DR

**NUEVO CA 92567** 



ASMT: 429260021, APN: 429260021 ANTHONY DURGIN, ETAL 19685 BROWN ST PERRIS CA 92570

ASMT: 429260022, APN: 429260022 DEBORAH ELLER, ETAL 33540 CIRCLE FIVE DR NUEVO CA 92567

ASMT: 429260023, APN: 429260023 ANTHONY CISNEROS 49260 FLIGHTLINE WAY AGUANGA CO 92536

ASMT: 429260024, APN: 429260024 CECILIA AGUAYO, ETAL 17632 CALLE DE AMIGOS MORENO VALLEY CA 92551

ASMT: 429260025, APN: 429260025 KATHLEEN STANLEY 8712 APPLE TREE LN CHERRY VALLEY CA 92223

ASMT: 429260051, APN: 429260051 MARYANN JAMES, ETAL 1335 CANA LN FALLBROOK CA 92028

ASMT: 429260078, APN: 429260078 GRACE WATZ, ETAL PO BOX 63 1605 NACOGDOCHES TX 75963 ASMT: 432030003, APN: 432030003 RICHARD STRAUB, ETAL 1455 N WARREN RD SAN JACINTO CA 92582

ASMT: 432030004, APN: 432030004 PINHEIRO FAMILY 10616 RYCROFT BAKERSFIELD CA 93311

ASMT: 432040015, APN: 432040015 SAN JACINTO COUNTRY INV C/O ALLEN SWEET P O BOX 4230 CARLSBAD CA 92018

ASMT: 432040016, APN: 432040016 LARRY ESPARZA, ETAL 6451 W 6 ST LOS ANGELES CA 90048

ASMT: 432040017, APN: 432040017 MARCIA WHITTENBURG, ETAL P O BOX 7115 HEMET CA 92545

ASMT: 432040018, APN: 432040018 WILLIAM ALEXANDER, ETAL 1369 ELBOW RD CHESAPEAKE VA 23320

ASMT: 432040021, APN: 432040021 SHELBRAN INV, ETAL P O BOX 2738 TEMECULA CA 92593 ASMT: 432050005, APN: 432050005 HARDMAN ANNE N ESTATE OF C/O STAN HARDMAN 7306 W 88TH ST LOS ANGELES CA 90045

ASMT: 432050006, APN: 432050006 DAVID PESTANO, ETAL C/O DAVID PESTANO 310 W INPERIAL AVE NO 1 EL SEGUNDO CA 90245

ASMT: 432050013, APN: 432050013 SAN JACINTO UNIFIED SCHOOL DIST 2045 S SAN JACINTO AVE SAN JACINTO CA 92583

ASMT: 432050022, APN: 432050022 ROSALIE BLACKBURN, ETAL 20197 NANDINA AVE PERRIS CA 92570

ASMT: 432050023, APN: 432050023 MARY COCHRAN 312 N WARREN RD SAN JACINTO, CA. 92582

ASMT: 432060001, APN: 432060001 ARLETTE BAUTISTA, ETAL 832 YUKON DR SAN JACINTO, CA. 92582

ASMT: 432060002, APN: 432060002 LAUREN RUSS, ETAL 842 YUKON DR SAN JACINTO, CA. 92582 ASMT: 432060003, APN: 432060003 CORY BAUMGARTNER 852 YUKON DR SAN JACINTO, CA. 92582

ASMT: 432060004, APN: 432060004 EFRAIN VAZQUEZ 872 YUKON DR SAN JACINTO, CA. 92582

ASMT: 432060005, APN: 432060005 STEVEN THOMPSON 892 YUKON DR SAN JACINTO, CA. 92582

ASMT: 432060006, APN: 432060006 IAN SYLVESTER 902 YUKON DR SAN JACINTO, CA. 92582

ASMT: 432060007, APN: 432060007 STEVEN NELSON 912 YUKON DR SAN JACINTO, CA. 92582

ASMT: 432060008, APN: 432060008 EDDA JONES, ETAL 922 YUKON DR SAN JACINTO, CA. 92582

ASMT: 432060009, APN: 432060009 SOCORRO DOMINGUEZ, ETAL 932 YUKON DR SAN JACINTO, CA. 92582 ASMT: 432060010, APN: 432060010 **ERIK MARTINEZ** 981 YUKON DR SAN JACINTO, CA. 92582

ASMT: 432060011, APN: 432060011 **ROSARIO COUGHLIN** 971 YUKON DR

SAN JACINTO, CA. 92582

ASMT: 432060012, APN: 432060012 ANABEL TOVA, ETAL 961 YUKON DR SAN JACINTO, CA. 92582

ASMT: 432060013, APN: 432060013 **GUADALUPE SMITH, ETAL** 951 YUKON DR SAN JACINTO, CA. 92582

ASMT: 432060014, APN: 432060014 TIFFANY DORSETT 931 YUKON DR SAN JACINTO, CA. 92582

ASMT: 432060015, APN: 432060015 REBECA BLAIR 921 YUKON DR SAN JACINTO, CA. 92582

ASMT: 432060016, APN: 432060016 ANGELA LINDSEY 911 YUKON DR SAN JACINTO, CA. 92582

ASMT: 432060017, APN: 432060017 CHERYL BRUNO, ETAL 901 YUKON DR SAN JACINTO, CA. 92582

ap suas

ASMT: 432060018, APN: 432060018 CARLA HERNANDEZ, ETAL 891 YUKON DR SAN JACINTO, CA. 92582

ASMT: 432060019, APN: 432060019 CARISSIMA BENGOCHEA, ETAL 871 YUKON DR SAN JACINTO, CA. 92582

ASMT: 432060020, APN: 432060020 HELEN DEVILBISS 851 YUKON DR SAN JACINTO, CA. 92582

ASMT: 432060021, APN: 432060021 QUINCY DELONEY 831 YUKON DR SAN JACINTO, CA. 92582

ASMT: 432070001, APN: 432070001 TERESA SCHINDLER, ETAL 796 AMHERST WAY SAN JACINTO, CA. 92582

ASMT: 432070002, APN: 432070002 LISA GUDINO, ETAL 794 AMHERST WAY SAN JACINTO, CA. 92582

Feed Paper



ASMT: 432070003, APN: 432070003 GRETCHEN MANNE, ETAL 792 AMHERST WAY SAN JACINTO, CA. 92582

ASMT: 432070004, APN: 432070004 HANS HANSEN, ETAL 782 AMHERST WAY SAN JACINTO, CA. 92582

ASMT: 432070005, APN: 432070005 CODY MEADER 772 AMHERST WAY SAN JACINTO, CA. 92582

ASMT: 432070006, APN: 432070006 KRISTIN SCHILZ, ETAL 762 AMHERST WAY SAN JACINTO, CA. 92582

ASMT: 432070007, APN: 432070007 KWOK LAM 752 AMHERST WAY SAN JACINTO, CA. 92582

ASMT: 432070008, APN: 432070008 ARTURO MENDEZ, ETAL 742 AMHERST WAY SAN JACINTO, CA. 92582

ASMT: 432070009, APN: 432070009 JONATHAN ADAMS 730 AMHERST WAY SAN JACINTO, CA. 92582 ASMT: 432070010, APN: 432070010 OBED BOJORQUEZ 720 AMHERST WAY SAN JACINTO, CA. 92582

ASMT: 432070011, APN: 432070011 HERBERT RODRIGUEZ 706 AMHERST WAY SAN JACINTO, CA. 92582

ASMT: 432070012, APN: 432070012 SANDY HOWARD 698 AMHERST WAY SAN JACINTO, CA. 92582

ASMT: 432070013, APN: 432070013 GABY WESSNER, ETAL 694 AMHERST WAY SAN JACINTO, CA. 92582

ASMT: 432071001, APN: 432071001 ANNA STEELE 693 AMHERST WAY SAN JACINTO, CA. 92582

ASMT: 432071002, APN: 432071002 DONALD SECCOMBE 697 AMHERST WAY SAN JACINTO, CA. 92582

ASMT: 432071003, APN: 432071003 ZERRICK DAVIS 705 AMHERST WAY SAN JACINTO, CA. 92582 ASMT: 432071004, APN: 432071004 SARAH PETERSON, ETAL 719 AMHERST WAY SAN JACINTO, CA. 92582

ASMT: 432071005, APN: 432071005 ESTHER LOPEZ 751 AMHERST WAY SAN JACINTO, CA. 92582

ASMT: 432071006, APN: 432071006 MICHAEL JAUREGUI, ETAL 761 AMHERST WAY SAN JACINTO, CA. 92582

ASMT: 432071007, APN: 432071007 TERESA ELROD, ETAL 771 AMHERST WAY SAN JACINTO, CA. 92582

ASMT: 432071008, APN: 432071008 MARCUS MURILLO 24782 FIRE FALLS DR MURRIETA CA 92562

ASMT: 432071009, APN: 432071009 MARTIN MAXWELL 250 N CORNWALL RD E LEBANON PA 17042

ASMT: 432071010, APN: 432071010 ALLAN STRINGER 795 AMHERST WAY SAN JACINTO, CA. 92582 ASMT: 432071011, APN: 432071011 KAYLA PRICE 740 JULIAN AVE SAN JACINTO, CA. 92582

ASMT: 432071012, APN: 432071012 RODOLFO ZUNIGA 728 JULIAN AVE SAN JACINTO, CA. 92582

ASMT: 432071013, APN: 432071013 RUBY ACEVES 716 JULIAN AVE SAN JACINTO, CA. 92582

ASMT: 432071014, APN: 432071014 NINFA GARCIA 702 JULIAN AVE SAN JACINTO, CA. 92582

ASMT: 432071015, APN: 432071015 FLAVIA TOSCANO, ETAL 694 JULIAN AVE SAN JACINTO, CA. 92582

ASMT: 432071016, APN: 432071016 CHRISTY COLEMAN 690 JULIAN AVE SAN JACINTO, CA. 92582

ASMT: 432071017, APN: 432071017 GENEVA GRATTS 691 BAILEY LN SAN JACINTO, CA. 92582 ASMT: 432071018, APN: 432071018 JOSHUA HUNNELL 695 BAILEY LN SAN JACINTO, CA. 92582

ASMT: 432071019, APN: 432071019 **GREGORY WEST** 14388 POINTER LOOP CORONA CA 92880

ASMT: 432071020, APN: 432071020 HAIYAN ZENG 16852 CANTENA DR CHINO HILLS CA 91709

ASMT: 432071021, APN: 432071021 **CHUN CHO** 729 BAILEY LN SAN JACINTO, CA. 92582

ASMT: 432071022, APN: 432071022 FRED CRUZ, ETAL 704 BAILEY LN SAN JACINTO, CA. 92582

ASMT: 432071023, APN: 432071023 **BRENT HENDERSON** 696 BAILEY LN SAN JACINTO, CA. 92582

ASMT: 432071024, APN: 432071024 MARC MELLOR 692 BAILEY LN SAN JACINTO, CA. 92582

ASMT: 432072001, APN: 432072001 YOLANDA BOYSAW 689 JULIAN AVE SAN JACINTO, CA. 92582

ASMT: 432072002, APN: 432072002 WENDY JAMESON, ETAL 693 JULIAN AVE SAN JACINTO, CA. 92582

ASMT: 432080001, APN: 432080001 TINA JACKSON 688 AMHERST WAY SAN JACINTO, CA. 92582

ASMT: 432080002, APN: 432080002 MARGARITA GONZALEZ 668 AMHERST WAY SAN JACINTO, CA. 92582

ASMT: 432080003, APN: 432080003 MARIA GUNNELL 3660 IVYDALE CT PASADENA CA 91107

ASMT: 432080004, APN: 432080004 JAMES SHELBY **632 AMHERST WAY** SAN JACINTO, CA. 92582

ASMT: 432080005, APN: 432080005 SIXTO VILLARREAL, ETAL 614 AMHERST WAY SAN JACINTO, CA. 92582

reed raper

ASMT: 432080006, APN: 432080006

DENISE STEVENS 606 AMHERST WAY SAN JACINTO, CA. 92582 ASMT: 432080013, APN: 432080013 BERENICE HERNANDEZ, ETAL 512 AMHERST WAY SAN JACINTO, CA. 92582

ASMT: 432080007, APN: 432080007

EMILY JENSEN, ETAL 594 AMHERST WAY SAN JACINTO, CA. 92582 ASMT: 432081001, APN: 432081001 KELLY WILSON, ETAL 511 AMHERST WAY SAN JACINTO, CA. 92582

ASMT: 432080008, APN: 432080008

RICHARD GRAVES 580 AMHERST WAY SAN JACINTO, CA. 92582 ASMT: 432081002, APN: 432081002 PAUL TITCOMBE 521 AMHERST WAY SAN JACINTO, CA. 92582

ASMT: 432080009, APN: 432080009

CARLOS REYES 568 AMHERST WAY SAN JACINTO, CA. 92582 ASMT: 432081003, APN: 432081003 JOE QUIMSON 533 AMHERST WAY

ASMT: 432080010, APN: 432080010

MARIE GUDINO 548 AMHERST WAY SAN JACINTO, CA. 92582 ASMT: 432081004, APN: 432081004 CARLOS OSORNO, ETAL 547 AMHERST WAY

SAN JACINTO, CA. 92582

SAN JACINTO, CA. 92582

ASMT: 432080011, APN: 432080011

DEVIN GRAY 534 AMHERST WAY SAN JACINTO, CA. 92582 ASMT: 432081005, APN: 432081005

ADAM GRIFFITH 567 AMHERST WAY SAN JACINTO, CA. 92582

ASMT: 432080012, APN: 432080012

EVERARDO ESPINOZA 522 AMHERST WAY SAN JACINTO, CA. 92582 ASMT: 432081006, APN: 432081006

GABRIELLE ROCHA, ETAL 579 AMHERST WAY SAN JACINTO, CA. 92582

ASMT: 432081007, APN: 432081007 JOSEPH ABUNDIZ, ETAL 593 AMHERST WAY SAN JACINTO, CA. 92582

ASMT: 432081008, APN: 432081008 ARNULFO SAPIEN, ETAL 605 AMHERST WAY SAN JACINTO, CA. 92582

ASMT: 432081009, APN: 432081009 CHERYL CARREATHERS 613 AMHERST WAY SAN JACINTO, CA. 92582

ASMT: 432081010, APN: 432081010 **KEVIN RENO** 631 AMHERST WAY SAN JACINTO, CA. 92582

ASMT: 432081011, APN: 432081011 RICARDO ALMEJO **37760 BOREL RD** MURRIETA CA 92563

ASMT: 432081012, APN: 432081012 ROXANNE HOUSTON, ETAL 667 AMHERST WAY SAN JACINTO, CA. 92582

ASMT: 432081013, APN: 432081013 JOHN WHYTE 5634 117TH AVE SE BELLEVUE WA 98006

ASMT: 432081014, APN: 432081014 WILLIAM ROBLES, ETAL 686 BAILEY LN SAN JACINTO, CA. 92582

ASMT: 432081015, APN: 432081015 RICARDO REYESTERRAZAS 664 BAILEY LN SAN JACINTO, CA. 92582

ASMT: 432081016, APN: 432081016 WILLIAM BRANDON 648 BAILEY LN SAN JACINTO, CA. 92582

ASMT: 432081017, APN: 432081017 RENEE HOPKINS, ETAL 630 BAILEY LN SAN JACINTO, CA. 92582

ASMT: 432081018, APN: 432081018 JOSE GALLEGOS 612 BAILEY LN SAN JACINTO, CA. 92582

ASMT: 432081019, APN: 432081019 **ELIAS LOPEZ** 604 BAILEY LN SAN JACINTO, CA. 92582

ASMT: 432081020, APN: 432081020 MICHAELINE RICHARDSON 592 BAILEY LN SAN JACINTO, CA. 92582

ASMT: 432081021, APN: 432081021

CEDRICK MARTIN 578 BAILEY LN SAN JACINTO, CA. 92582 ASMT: 432082002, APN: 432082002 ANTHONY GRINER 662 JULIAN AVE SAN JACINTO, CA. 92582

ASMT: 432081022, APN: 432081022 RACHEL OSORIO, ETAL

566 BAILEY LN SAN JACINTO, CA. 92582 ASMT: 432082003, APN: 432082003 **ERICK JUAREZ** 646 JULIAN AVE SAN JACINTO, CA. 92582

ASMT: 432081023, APN: 432081023

DAVID SWICK 546 BAILEY LN SAN JACINTO, CA. 92582 ASMT: 432082004, APN: 432082004 SANTIAGO CAMPOS 628 JULIAN AVE SAN JACINTO, CA. 92582

ASMT: 432081024, APN: 432081024 RAMONA CONTRERAS, ETAL 532 BAILEY LN SAN JACINTO, CA. 92582

ASMT: 432082005, APN: 432082005 JASON BRADBURY 9 JORDAN CT SANDIA PARK NM 87047

ASMT: 432081025, APN: 432081025 DEENA REQUELMAN, ETAL 520 BAILEY LN SAN JACINTO, CA. 92582

ASMT: 432082006, APN: 432082006 PO SIA **602 JULIAN AVE** SAN JACINTO, CA. 92582

ASMT: 432081026, APN: 432081026 LADAWN JENKINS 510 BAILEY LN SAN JACINTO, CA. 92582

ASMT: 432082007, APN: 432082007 LAWRENCE VASQUEZ 603 BAILEY LN SAN JACINTO, CA. 92582

ASMT: 432082001, APN: 432082001 AMY STEVENS, ETAL 684 JULIAN AVE

ASMT: 432082008, APN: 432082008 LEE MCINTIRE 611 BAILEY LN SAN JACINTO, CA. 92582

SAN JACINTO, CA. 92582



ASMT: 432082009, APN: 432082009 PAULA JORDAN, ETAL

629 BAILEY LN

SAN JACINTO, CA. 92582

ASMT: 432082010, APN: 432082010

JOSE FLORES 647 BAILEY LN

SAN JACINTO, CA. 92582

ASMT: 432082011, APN: 432082011

MICHAEL GARDNER

665 BAILEY LN

SAN JACINTO, CA. 92582

ASMT: 432082012, APN: 432082012

ANGELINA HERRERA, ETAL

685 BAILEY LN

SAN JACINTO, CA. 92582

ASMT: 432083001, APN: 432083001

RYAN HOLT

509 BAILEY LN

SAN JACINTO, CA. 92582

ASMT: 432083002, APN: 432083002

JAMES SMITH

519 BAILEY LN

SAN JACINTO, CA. 92582

ASMT: 432083003, APN: 432083003

ROBERT BARRAGAN, ETAL

531 BAILEY LN

796C @ 1 317 A3

SAN JACINTO, CA. 92582

ASMT: 432083004, APN: 432083004

EDITH MCFARLANE, ETAL

545 BAILEY LN

SAN JACINTO, CA. 92582

ASMT: 432083005, APN: 432083005

LOURDES VAZQUEZ, ETAL

565 BAILEY LN

SAN JACINTO, CA. 92582

ASMT: 432083006, APN: 432083006

OSCAR MELARA, ETAL

**577 BAILEY LN** 

SAN JACINTO, CA. 92582

ASMT: 432083007, APN: 432083007

ERICA HERRERA, ETAL

**576 JULIAN AVE** 

SAN JACINTO, CA. 92582

ASMT: 432083008, APN: 432083008

**GUILLERMO LLAMAS** 

564 JULIAN AVE

SAN JACINTO, CA. 92582

ASMT: 432083009, APN: 432083009

LEE JOPLING, ETAL

544 JULIAN AVE

SAN JACINTO, CA. 92582

ASMT: 432083010, APN: 432083010

**CORTNEY GATES** 

530 JULIAN AVE

SAN JACINTO, CA. 92582

ASMT: 432083011, APN: 432083011 IRMA DIAZ 518 JULIAN AVE SAN JACINTO, CA. 92582

ASMT: 432084006, APN: 432084006 MARIBEL NAVARRO 555 JULIAN AVE SAN JACINTO, CA. 92582

ASMT: 432083012, APN: 432083012 KIRITAN WILLIAM 508 JULIAN AVE SAN JACINTO, CA. 92582

ASMT: 432084007, APN: 432084007 LEANN LANCE 563 JULIAN AVE SAN JACINTO, CA. 92582

ASMT: 432084001, APN: 432084001 STEPHEN WEST, ETAL P O BOX 1157 ROMOLAND CA 92585

ASMT: 432084008, APN: 432084008 ELIZABETH PEREZ, ETAL 575 JULIAN AVE SAN JACINTO, CA. 92582

ASMT: 432084002, APN: 432084002 SUSAN HAKANSSON, ETAL 507 JULIAN AVE SAN JACINTO, CA. 92582

ASMT: 432084009, APN: 432084009 TERRY BENNETT 591 JULIAN AVE SAN JACINTO, CA. 92582

ASMT: 432084003, APN: 432084003 ANGELA VEVODA, ETAL 517 JULIAN AVE SAN JACINTO, CA. 92582

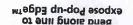
ASMT: 432084010, APN: 432084010 MIRTA COLON, ETAL 601 JULIAN AVE SAN JACINTO, CA. 92582

ASMT: 432084004, APN: 432084004 STELLA NEVAREZ, ETAL 529 JULIAN AVE SAN JACINTO, CA. 92582

ASMT: 432084011, APN: 432084011 MELODY COONS, ETAL 609 JULIAN AVE SAN JACINTO, CA. 92582

ASMT: 432084005, APN: 432084005 ROBERT BARNARD 543 JULIAN AVE SAN JACINTO, CA. 92582

ASMT: 432084012, APN: 432084012 JAMES CASIN, ETAL 627 JULIAN AVE SAN JACINTO, CA. 92582



ASMT: 432084013, APN: 432084013 MARIA LAMB, ETAL 645 JULIAN AVE SAN JACINTO, CA. 92582

ASMT: 432084014, APN: 432084014 LANCE GRIER 663 JULIAN AVE SAN JACINTO, CA. 92582

ASMT: 432084015, APN: 432084015 JAMIE VANDEN AKKER, ETAL 683 JULIAN AVE SAN JACINTO, CA. 92582

ASMT: 432102017, APN: 432102017 DESHA PORTER 201 POMEGRANATE ST SAN JACINTO, CA. 92582

ASMT: 432102018, APN: 432102018 ANA LUGO, ETAL 4839 DEEBOYAR AVE LAKEWOOD CA 90712

ASMT: 432102019, APN: 432102019 JOHN HARRIS, ETAL 221 POMEGRANATE ST SAN JACINTO, CA. 92582

ASMT: 432102020, APN: 432102020 PATRICIA NUCKOLS, ETAL 231 POMEGRANATE ST SAN JACINTO, CA. 92582

eybose Lob-nb Ende..

ASMT: 432120005, APN: 432120005 SJ COTTONWOOD COMMERCIAL PARTNERS 5340 LOCHMOOR DR RIVERSIDE CA 92507

ASMT: 432120006, APN: 432120006 FOCUS OPPORTUNITY GROUP ONE 7938 IVANHOE AVE NO 200 LA JOLLA CA 92037

ASMT: 432120009, APN: 432120009 ESSIE BOOTSMA, ETAL 32190 RAMONA EXPY LAKEVIEW CA 92567

ASMT: 432140001, APN: 432140001 MANUELLA VENEGAS, ETAL 23251 HIGH POST RD HOMELAND, CA. 92548

ASMT: 432140004, APN: 432140004 SIU LINGAN 4713 W BALLAST PT BL TAMPA FL 33611

ASMT: 432140005, APN: 432140005 M SALGADO, ETAL 14252 GREEN VALLEY DR A TUSTIN CA 92780

ASMT: 432140006, APN: 432140006 ANN ELLIOTT, ETAL 8011 DRIFTWOOD DR HUNTINGTON BEACH CA 92646 ASMT: 432140007, APN: 432140007 RAQUEL TITCOMB, ETAL 33480 DOUBLE DIBBLE RD NUEVO CA 92567

ASMT: 432140008, APN: 432140008 REYNA BOWMAN, ETAL 4228 ANNISA AVE HEMET CA 92544

ASMT: 432140011, APN: 432140011 ANGELS 24 7 MINISTRIES C/O RICHARD RUSSELL 729 S ELK ST HEMET CA 92543

ASMT: 432140012, APN: 432140012 IDA LANE PROP C/O BRUCE M WALLIS 28020 HEMET ST HEMET CA 92544

ASMT: 432140013, APN: 432140013 RIVERSIDE CO REGIONAL PARK OPEN SPACE C/O DEPT BLDG SERV REAL PROP DIV 3133 MISSION INN AVE RIVERSIDE CA 92507

ASMT: 432150001, APN: 432150001 GERALDINE SEVERNS, ETAL 1045 E MORTON PL HEMET CA 92543

ASMT: 432150004, APN: 432150004 MARTY WALLKAMM, ETAL 40854 GIBBEL RD HEMET CA 92544 ASMT: 432150005, APN: 432150005 MARY WILLIS C/O MARY LARSON 7050 LEWIS LN SAN LUIS OBISPO CA 93401

ASMT: 432150006, APN: 432150006 STEVEN THOMAS, ETAL 8290 TULA ST LONG BEACH CA 90828

ASMT: 432150007, APN: 432150007 PATRICIA OLEARY, ETAL 23621 CALIFORNIA AVE HEMET, CA. 92545

ASMT: 432150008, APN: 432150008 NANCY LAWRENCE, ETAL P O BOX 2233 HOMELAND CA 92548

ASMT: 432150009, APN: 432150009 PATSY WELLS P O BOX 872 WINCHESTER CA 92596

ASMT: 432150010, APN: 432150010 GARY TOMPKINS 202 N LONE HILL AVE GLENDORA CA 91741

ASMT: 432150011, APN: 432150011 BRYAN KAUFMAN 419 W 3RD ST SAN DIMAS CA 91773 ASMT: 432150012, APN: 432150012

VELMA PACKHAM, ETAL 23985 CALIFORNIA AVE HEMET, CA. 92545

ASMT: 432150020, APN: 432150020 VIRGINIA LOPEZ, ETAL 3337 W FLORIDA AVE NO 144 HEMET CA 92545

ASMT: 432150013, APN: 432150013

LAURA VELASCO, ETAL 23981 CALIFORNIA AVE HEMET, CA. 92545

ASMT: 432150021, APN: 432150021 RICHARD ALLSHOUSE, ETAL P O BOX 2729 LAGUNA HILLS CA 92654

ASMT: 432150014, APN: 432150014

SCOTT VAUGHN 23550 CALIFORNIA AVE HEMET, CA. 92545

ASMT: 432150022, APN: 432150022 ELENA BRUGMAN, ETAL **27699 BALBOA CT** MENIFEE CA 92585

ASMT: 432150015, APN: 432150015

TIEN HOANG MAI 9938 BOLSA AVE NO 202 WESTMINSTER CA 92683 ASMT: 432150023, APN: 432150023 **PEGGIE SHERMAN** 23801 CALIFORNIA AVE HEMET, CA. 92545

ASMT: 432150017, APN: 432150017 **GHASSAN TAHHAN** 

9189 SVL BOX VICTORVILLE CA 92395 ASMT: 432150024, APN: 432150024 PEGGY SWAIM, ETAL 23891 CALIFORNIA AVE HEMET, CA. 92545

ASMT: 432150018, APN: 432150018

KENNETH CALL 23701 CALIFORNIA AVE HEMET, CA. 92544

ASMT: 432150025, APN: 432150025 SHARON HAMILTON, ETAL 23925 CALIFORNIA AVE HEMET, CA. 92545

ASMT: 432150019, APN: 432150019

MARIA GONZALEZ, ETAL 1032 N ROSEMONT ST ANAHEIM CA 92085

ASMT: 432150026, APN: 432150026 VIRGIL SPARKS C/O JOYCE SPARKS **BOX 1016** SAN JACINTO CA 92581



ASMT: 432160001, APN: 432160001 GAY METZGER, ETAL 23055 BEECH ST HEMET, CA. 92545

ASMT: 432160009, APN: 432160009 KIRK VANORSDEL 23050 BEECH ST HEMET, CA. 92545

ASMT: 432160003, APN: 432160003 SHEILA GARCIA, ETAL 23135 BEECH ST HEMET, CA. 92545 ASMT: 432160010, APN: 432160010 ADRIAN METZGER 23150 BEECH ST HEMET, CA. 92545

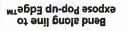
ASMT: 432160004, APN: 432160004 MARY PEEBLES, ETAL 23255 BEECH ST HEMET, CA. 92545 ASMT: 432160011, APN: 432160011 JOANNE MORELLO P O BOX 8500 HOMELAND CA 92548

ASMT: 432160005, APN: 432160005 SHERRI WEST C/O HAROLD WEST JR P O BOX 890007 TEMECULA CA 92589 ASMT: 432160012, APN: 432160012 ARTHUR GREEN, ETAL 23250 BEECH ST HEMET, CA. 92545

ASMT: 432160006, APN: 432160006 BRANDEN CENTANNI 23305 BEECH ST HEMET, CA. 92545 ASMT: 432160013, APN: 432160013 PHUONG LAM, ETAL 17382 CHILMARK LN HUNTINGTON BEACH CA 92649

ASMT: 432160007, APN: 432160007 JULIE PERKINS, ETAL 23435 BEECH ST HEMET, CA. 92545 ASMT: 432160014, APN: 432160014 LINDA VILLANUEVA, ETAL 23460 BEECH ST HEMET, CA. 92545

ASMT: 432160008, APN: 432160008 DIANA ZIRWES 23475 BEECH ST HEMET, CA. 92545 ASMT: 432160015, APN: 432160015 KARI GRASS, ETAL 23480 BEECH ST HEMET, CA. 92545





ASMT: 432160017, APN: 432160017 MARGARET KIM 23255 WARREN RD SAN JACINTO CA 92582

ASMT: 432160018, APN: 432160018 DONNA NICHOLS 1901 MARINERS DR NEWPORT BEACH CA 92660

ASMT: 432160020, APN: 432160020 LAURENE ANASTASI, ETAL 1250 8TH ST MANHATTAN BEACH CA 90266

ASMT: 432160021, APN: 432160021 REECE WAITERS, ETAL 1275 N CRAIG AVE PASADENA CA 91104

ASMT: 432160022, APN: 432160022 DEBORAH FAMILY TRUST, ETAL 2811 N CASITAS AVE ALTADENA CA 91001

ASMT: 432170001, APN: 432170001 MARIA BARRAGAN 35010 FIRECAT RD HEMET, CA. 92545

ASMT: 432170002, APN: 432170002 SIERRA MCPHERSON 35050 FIRECAT RD HEMET CA 92545 ASMT: 432170003, APN: 432170003 FRANCES HENLEY, ETAL 35075 FIRECAT RD HEMET CA 92545

ASMT: 432170004, APN: 432170004 LOUISE CAMPBELL, ETAL 23746 CALIFORNIA AVE HEMET, CA. 92545

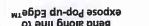
ASMT: 432170005, APN: 432170005 JEAN GOTT, ETAL 23550 BEECH ST HEMET, CA. 92545

ASMT: 432170007, APN: 432170007 CHRISTOPHER GRAY P O BOX 892 SAN JACINTO CA 92581

ASMT: 432170008, APN: 432170008 LISA POWELL, ETAL 23592 BEECH ST HEMET, CA. 92545

ASMT: 432170011, APN: 432170011 R SCHEU, ETAL 526 KANSAS ST EL SEGUNDO CA 90245

ASMT: 432170013, APN: 432170013 ANGIE NUNEZ, ETAL 21720 FORNT ST WILDOMAR CA 92595



ASMT: 432170014, APN: 432170014

LELA VALENCIA, ETAL

P O BOX 665 HEMET CA 92546 MARY PYKA MARY LYNN PYKA 12322 KINGSPINE AVE

ASMT: 432170024, APN: 432170024

SAN DIEGO CA 92131

ASMT: 432170015, APN: 432170015

**GWENDELLYN CRUISE** 

4539 MALIA ST

HONOLULU HI 96821

ASMT: 432170025, APN: 432170025

C DEV GROUP, ETAL **C&C DEV GROUP** 

7610 KENDRICK CROSSING LN

LOUISVILLE KY 40291

ASMT: 432170018, APN: 432170018

PHILIP CHOI

10140 ORANGE BLOSSOM CIR

VILLA PARK CA 92861

ASMT: 432180001, APN: 432180001

SUN VALLEY ESTATES 11510 CAMINITO GARCIA SAN DIEGO CA 92131

ASMT: 432170020, APN: 432170020

CITY OF HEMET 450 E LATHAM AVE **HEMET CA 92543** 

ASMT: 432180002, APN: 432180002

JENNIFER VANDAM, ETAL 3190 COTTONWOOD AVE SAN JACINTO CA 92582

ASMT: 432170021, APN: 432170021

**BRIGITTA GRIMALDI** 23981 WARREN RD SAN JACINTO, CA. 92583 ASMT: 432260023, APN: 432260023

ESPLANADE, ETAL

C/O MCRAE GROUP OF CO 8800 N GAINEY CTR DR 255 SCOTTSDALE AZ 85258

ASMT: 432170022, APN: 432170022

BRIGITTA BRASWELL

P O BOX 598

HEMET CA 92546

ASMT: 448060001, APN: 448060001

HEMET WARREN

8383 WILSHIRE BL STE 920 BEVERLY HILLS CA 90211

ASMT: 432170023, APN: 432170023

SAN JACINTO CHURCH OF THE NAZARENE

C/O SHEPHERDS HOUSE

P O BOX 1299

SAN JACINTO CA 92581

ASMT: 455040029, APN: 455040029

SAN JACINTO PROP INC C/O SOUTH COAST TITLE CO

1100 QUAIL ST STE 100

NEWPORT BEACH CA 92660

ASMT: 455040037, APN: 455040037 LAYLA VALLEJO, ETAL 226 S REDWOOD AVE APT C BREA CA 92821

ASMT: 455060001, APN: 455060001 **ALICIA SUAREZ** 24300 JUNIPER SPRINGS RD HOMELAND, CA. 92548

ASMT: 455060002, APN: 455060002 LYLE EVANS, ETAL 24420 JUNIPER SPRINGS RD HOMELAND CA 92548

ASMT: 455060004, APN: 455060004 DAVID CARNEY 24480 JUNIPER SPRINGS RD HOMELAND, CA. 92548

ASMT: 455060006, APN: 455060006 MARIA RUIZ, ETAL 1092 RUBY DR PERRIS CA 92571

ASMT: 455060008, APN: 455060008 LORAINE FORSBERG 24520 JUNIPER SPRINGS RD HOMELAND, CA. 92548

ASMT: 455060009, APN: 455060009 JOHN JIMENEZ, ETAL 29808 DESERT HILLS RD SUN CITY CA 92586

ASMT: 455060010, APN: 455060010 **ALFRED JIMENEZ** 24560 JUNIPER SPRINGS RD HOMELAND CA 92548

ASMT: 455060011, APN: 455060011 TRUST, ETAL P O BOX 5672 NEWPORT BEACH CA 92662

ASMT: 455060012, APN: 455060012 SHER CAMPBELL, ETAL 49800 HIGHWAY 74 HEMET CA 92544

ASMT: 455060020, APN: 455060020 JEANETTE WELLS P O BOX 6500 HOMELAND CA 92548

ASMT: 455060022, APN: 455060022 **GILBERT KAMMERZELL** 24470 JUNIPER SPRINGS RD HOMELAND, CA. 92548

ASMT: 455060026, APN: 455060026 LORRAINE WILLIAMS, ETAL 53 BOLD FORBES PERRIS CA 92571

ASMT: 455060030, APN: 455060030 JOSE VELADOR 24600 JUNIPER SPRINGS DR HOMELAND, CA. 92548

ASMT: 455060032, APN: 455060032

JOSE VELADOR 24600 MANZANITA RD HOMELAND CA 92548 ASMT: 455080006, APN: 455080006 MARISOL BIELMA 1705 PICO BLV NO 134 SANTA MONICA CA 90405

ASMT: 455060033, APN: 455060033

ALVARO PINA 26872 VISTA AVE PERRIS CA 92570 ASMT: 455080009, APN: 455080009 NORMAN BARNARD 35899 RED BLUFF PL MURRIETA CA 92562

ASMT: 455060034, APN: 455060034

AUDREY LANGE 23332 STONE RIDGE DR MURRIETA CA 92562 ASMT: 455080011, APN: 455080011 ROBERT CROWDER, ETAL 12610 CLAIRE DR POWAY CA 92064

ASMT: 455060035, APN: 455060035 LYLE EVANS, ETAL

P O BOX 11 BLOOMINGTON CA 92316 ASMT: 455080012, APN: 455080012 SHIN KANG 25585 EL TORO RD LAKE ELSINORE CA 92532

ASMT: 455060036, APN: 455060036

BARBARA RUFUS, ETAL 24310 JUNIPER SPRINGS RD HOMELAND, CA. 92548 ASMT: 455080013, APN: 455080013 SAM FIVE ENTERPRISES 7040 AVE ENCINAS 104205 CARLSBAD CA 92009

ASMT: 455070017, APN: 455070017

MV IRONWOOD INV SIX C/O TOM BOBOWSKI 990 HIGHLAND DR NO 204 SOLANA BEACH CA 92075 ASMT: 455080014, APN: 455080014 JOHN NJAU 5601 ANNETTE ST BAKERSFIELD CA 93313

ASMT: 455080001, APN: 455080001

PAUL GRABER P O BOX 11689 BURBANK CA 91510 ASMT: 455080015, APN: 455080015 SATAWAT JUMNIENPHOL 1000 CHESTER BLVD RICHMOND IN 47374 ASMT: 455080016, APN: 455080016 JUVEN CASTRO P O BOX 10905 SANTA ANA CA 92711

ASMT: 455080017, APN: 455080017 AYOUNG LIVING TRUST, ETAL C/O JUN Y KIM 15518 STARVIEW ST LAKE ELSINORE CA 92530

ASMT: 455080018, APN: 455080018 AHMAD DIAB P O BOX 1031 PALM SPRINGS CA 92263

ASMT: 455080019, APN: 455080019 DAVID MCCAULEY 640 SAN MATEO CIR HEMET CA 92543

ASMT: 455080020, APN: 455080020 SHIH CHIEH MEI, ETAL 2515 FIDELIDAD DR HACIENDA HEIGHTS CA 91745

ASMT: 455080024, APN: 455080024 VIRGINIA WEYLER TRUST, ETAL C/O CAMILLE WEYLER MCELHINNEY 24849 CALIFORNIA AVE HEMET CA 92545

ASMT: 455090005, APN: 455090005 ROSEMARIE DENNIS, ETAL P O BOX 106 SUN CITY CA 92586 ASMT: 455090006, APN: 455090006 SHELLIE JUDEN 24951 CALIFORNIA AVE HEMET, CA. 92545

ASMT: 455090016, APN: 455090016 JULIE BOERSMA 25020 CALIFORNIA AVE HEMET, CA. 92545

ASMT: 455090020, APN: 455090020 CLF CALIF GENERAL PARTNERSHIP 420 N MCKINLEY ST 111 CORONA CA 92879

ASMT: 455090021, APN: 455090021 BRENDA BLACK, ETAL P O BOX 2358 SUN CITY CA 92586

ASMT: 455090022, APN: 455090022 CHRISTINE MCNABNEY, ETAL 24600 CALIFORNIA AVE HEMET, CA. 92543

ASMT: 455090023, APN: 455090023 CONSUELO LLAMAS, ETAL 23850 LEMON AVE PERRIS CA 92570

ASMT: 455090024, APN: 455090024 REINHART CANYON ASSOC 8800 N GAINEY CENTER 255 SCOTTSDALE AZ 85258 ASMT: 455090031, APN: 455090031 REINHART CANYON ASSOC 8800 N GAINEY CTR NO 255 SCOTTSDALE AZ 85258 ASMT: 455100004, APN: 455100004 JEROME JAECKELS 34306 HWY 74 HEMET CA 92545

ASMT: 455090047, APN: 455090047 MAZE STONE VILLAGE INC 24515 CALIFORNIA AVE HEMET, CA. 92545 ASMT: 455100005, APN: 455100005 JEROME JAECKELS 34306 HIGHWAY 74 HEMET CA 92545

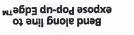
ASMT: 455090048, APN: 455090048 SHERRYN DIGBY, ETAL 25080 CALIFORNIA HEMET CA 92545 ASMT: 455100006, APN: 455100006 KAAREN LOOTS, ETAL 24789 LOS RANCHERIAS RD HEMET, CA. 92545

ASMT: 455090049, APN: 455090049 SHERRYN DIGBY, ETAL 25080 CALIFORNIA AVE HEMET, CA. 92545 ASMT: 455100007, APN: 455100007 MARCELLA THOMPSON, ETAL 24781 LOS RANCHERIAS RD HEMET, CA. 92545

ASMT: 455090051, APN: 455090051 REINHART CANYON PROP 8800 N GAINEY CTR STE 255 SCOTTSDALE AZ 85258 ASMT: 455100010, APN: 455100010 TODD GALLEMORE, ETAL 24611 LOS RANCHERIAS RD HEMET, CA. 92545

ASMT: 455100002, APN: 455100002 MARSHA HOVIVIAN, ETAL 35051 TRES CERRITOS AVE HEMET, CA. 92545 ASMT: 455100011, APN: 455100011 CYNTHIA HOFFERWESSELINK, ETAL 24555 LOS RANCHERIAS RD HEMET, CA. 92545

ASMT: 455100003, APN: 455100003 TRES CERRITOS REAL ESTATE TRUST C/O CASH HOVIVIAN 35051 TRES CERRITOS HEMET CA 92545 ASMT: 455100016, APN: 455100016 WILLIAM WHITE, ETAL 24485 LOS RANCHERIAS RD HEMET, CA. 92545





ASMT: 455100017, APN: 455100017 MARY THIBODEAUX, ETAL 27316 IDA LN HEMET CA 92544

ASMT: 455100018, APN: 455100018 LEV BERGER 2115 FLAMETREE WAY HEMET CA 92545

ASMT: 455100035, APN: 455100035 R RASNER 24751 LOS RANCHERIAS RD HEMET, CA. 92545

ASMT: 455100038, APN: 455100038 JIMMY FULLER 35480 PONY TRAIL RD HEMET CA 92545

ASMT: 455110014, APN: 455110014 HELEN HIGGINS, ETAL 10426 CASANES AVE DOWNEY CA 90241

ASMT: 455110017, APN: 455110017 MARY BOERSMA, ETAL 1224 STEPSTONE CT HEMET CA 92545

ASMT: 455120001, APN: 455120001 JESSICA WILLIAMS, ETAL 25210 CALIFORNIA AVE HEMET, CA. 92545 ASMT: 455120002, APN: 455120002 JEROME JAECKELS 34306 US HIGHWAY 74 HEMET CA 92545

ASMT: 455120003, APN: 455120003 CAROLYN ADAMS, ETAL 25300 CALIFORNIA AVE HEMET, CA. 92545

ASMT: 455120009, APN: 455120009 HEMET LAND C/O TULSI SAVANI 1142 DIAMOND BAR BLV 456 DIAMOND BAR CA 91765

ASMT: 455120019, APN: 455120019 MONTE WELLS 25490 CALIFORNIA ST HEMET, CA. 92545

ASMT: 455120020, APN: 455120020 CHRIS LACY 25434 CALIFORNIA AVE HEMET, CA. 92545

ASMT: 455120033, APN: 455120033 JOSE GONZALEZ, ETAL C/O JOSE M GONZALEZ 25062 LOS RANCHERIAS RD HEMET, CA. 92545

ASMT: 455120034, APN: 455120034 CYNTHIA DUGUID, ETAL 25124 LOS RANCHERIAS RD HEMET, CA. 92545

ASMT: 455120035, APN: 455120035 CYNTHIA WILLIAMS, ETAL 25186 LOS RANCHERIAS HEMET CA 92545

ASMT: 455120036, APN: 455120036 TIC INV CO C/O JACMAR CO 2200 W VALLEY BLV

ALHAMBRA CA 91803

ASMT: 455120037, APN: 455120037 MINHCHAU NGUYEN, ETAL 25310 LOS RANCHERIAS HEMET, CA. 92545

ASMT: 455120038, APN: 455120038 DOREEN KLEIN, ETAL 25372 LOS RANCHERIAS RD HEMET, CA. 92545

ASMT: 455120039, APN: 455120039 **BONITA CROSS** 25433 LOS RANCHERIAS RD HEMET CA 92545

ASMT: 455120040, APN: 455120040 JUANITA DANIELSON 25496 RANCHERIAS RD HEMET, CA. 92545

ASMT: 455120041, APN: 455120041 JUDY FORKNER 25061 RANCHERIAS RD HEMET, CA. 92545

ASMT: 455120042, APN: 455120042 ANGELINA FLORES, ETAL 25123 RANCHERIAS RD HEMET, CA. 92545

ASMT: 455120043, APN: 455120043 JEANENE BERNARDIN, ETAL 25185 LOS RANCHERIAS RD HEMET, CA. 92545

ASMT: 455120044, APN: 455120044 MARY ALDRICH, ETAL 25247 LOS RANCHERIAS RD HEMET, CA. 92545

ASMT: 455120045, APN: 455120045 SHELLEY HOIDAHL, ETAL 25309 RANCHERIAS RD HEMET, CA. 92545

ASMT: 455120046, APN: 455120046 MARIA CISNEROS, ETAL 25371 LOS RANCHERIAS RD HEMET, CA. 92545

ASMT: 455120047, APN: 455120047 VICTORIA ANKRUM, ETAL 25433 RANCHERIAS RD HEMET, CA. 92545

ASMT: 455120048, APN: 455120048 **CLIFFORD JOHNSON** C/O JEFFRY K JOHNSON 11282 LAURIANNE LN GARDEN GROVE CA 92641

ASMT: 455120049, APN: 455120049 CORALEEN NARVAEZ, ETAL 35375 TRES CERRITOS AVE HEMET, CA. 92545

ASMT: 455120050, APN: 455120050 MARCOS MENJIVAR 25105 HYATT AVE HEMET, CA. 92545

ASMT: 455120051, APN: 455120051 KRISTEN VIENNA 25275 HYATT AVE HEMET, CA. 92545

ASMT: 455120052, APN: 455120052 CATHERINE FIRTH, ETAL 25475 HYATT AVE HEMET, CA. 92545

ASMT: 455120053, APN: 455120053 MWD C/O ASSEST MANAGEMENT P O BOX 54153 LOS ANGELES CA 90054

ASMT: 455120062, APN: 455120062 JEROME KELLEY 25601 THOROUGHBRED LN HEMET, CA. 92545

ASMT: 455120064, APN: 455120064 CHARLIE SILVERBERG, ETAL 25190 HYATT AVE HEMET, CA. 92545

- 6

ASMT: 455120065, APN: 455120065 RONALD BROOKS, ETAL 25100 THOROUGHBRED LN HEMET, CA. 92545

ASMT: 455120067, APN: 455120067 ROBERT MITCHELL 25240 THOROUGHBRED LN HEMET CA 92546

ASMT: 455130009, APN: 455130009 PATRICIA MANGINI, ETAL 6905 W DEVONSHIRE HEMET CA 92545

ASMT: 455130011, APN: 455130011 7 SUMMIT PROP 2 C/O ROSENTHAL & EXCELL 1600 E FLORIDA AVE STE 110 HEMET CA 92544

ASMT: 455130012, APN: 455130012 RIVERSIDE COUNTY TRANSPORTATION COM C/O RIGHT OF WAY DEPT P O BOX 12008 RIVERSIDE CA 92502

ASMT: 455130015, APN: 455130015 KALIP CHAUDHURI 42830 CHAUDHURI CIR HEMET CA 92544

ASMT: 455130043, APN: 455130043 HEXAGONAL PARTNERSHIP C/O GIRDHARI PUROHIT 1225 E LATHAM AVE NO B HEMET CA 92543

ASMT: 455130056, APN: 455130056 HEARTLAND GOLF C/O LANDSCAPE UNLIMITED 1201 ARIES DR LINCOLN NE 68512

ASMT: 455170004, APN: 455170004 LAURA VELASCO, ETAL

P O BOX 328 WINCHESTER CA 92596

ASMT: 455170005, APN: 455170005

CATALINA JAFFE 25900 TRUELSON ST HEMET, CA. 92545

ASMT: 455170008, APN: 455170008

JEFFSTRA INC

8306 WILSHIRE BLV PH 10 BEVERLY HILLS CA 90211

ASMT: 455170012, APN: 455170012

IRENE GANJI, ETAL 2929 1ST AVE APT 917 SEATTLE WA 98121

ASMT: 455210005, APN: 455210005

**GERRI BROWN** P O BOX 513 **NUEVO CA 92567** 

ASMT: 455210011, APN: 455210011

BEATRIZ SANTILLAN, ETAL

24205 HODGES LN HOMELAND, CA. 92548 ASMT: 455210012, APN: 455210012

BETTY HODGES, ETAL 24217 HODGES LN HOMELAND, CA. 92548

ASMT: 455210013, APN: 455210013

BETTY HODGES, ETAL **24218 HODGES LN** HOMELAND, CA. 92548

ASMT: 455210014, APN: 455210014

**NANCY HARRIS** 

**24195 DOGWOOD LN NO 6** HOMELAND CA 92548

ASMT: 455210021, APN: 455210021

MARY STARK, ETAL

24260 JUNIPER SPRINGS RD HOMELAND, CA. 92548

ASMT: 455210023, APN: 455210023 CHRISTOPHER MOHR, ETAL

24320 JUNIPER SPRINGS RD HOMELAND, CA. 92548

ASMT: 455210025, APN: 455210025

SHELLEY RAM, ETAL

24210 JUNIPER SPRINGS RD

HOMELAND, CA. 92548

ASMT: 455210026, APN: 455210026 ISAIAS SAGRERO

24240 JUNIPER SPRINGS RD HOMELAND, CA. 92548

ASMT: 455210030, APN: 455210030 DAWN MARAGNO, ETAL 24200 JUNIPER SPRINGS RD HOMELAND, CA. 92548

ASMT: 455210033, APN: 455210033 MARTHA TRUJILLO, ETAL 24198 JUNIPER HILLS RD

HOMELAND, CA. 92548

ASMT: 455210038, APN: 455210038 REBECCA GREEN, ETAL 24220 JUNIPER SPRINGS RD HOMELAND, CA. 92548

ASMT: 455210039, APN: 455210039 MICHAEL DUNN 33275 INYO RD HOMELAND, CA. 92548

ASMT: 455210040, APN: 455210040 SHARON TORMEY 33315 INYO RD HOMELAND, CA. 92548

ASMT: 455210041, APN: 455210041 ELRY GUFFEY P O BOX 44 NUEVO CA 92567

ASMT: 455210042, APN: 455210042 PATRICIA CHRISTENSEN, ETAL 33405 INYO RD HOMELAND, CA. 92548 ASMT: 455210043, APN: 455210043 CHEYENNA ORTIZ, ETAL 30250 YUCCA AVE NUEVO CA 92567

ASMT: 455210044, APN: 455210044 LISA LEWICK, ETAL 24206 JUNIPER HILLS RD HOMELAND, CA. 92548

ASMT: 455210045, APN: 455210045 SPERRY INV 29260 CALLE DE CABALLOS ROMOLAND CA 92585

ASMT: 455210046, APN: 455210046 SUSANA SANDOVAL, ETAL 24196 JUNIPER SPRINGS HOMELAND CA 92548

ASMT: 455210047, APN: 455210047 VERONICA QUINTANAR, ETAL C/O VERONICA QUINTANAR 24092 AGATE LN HOMELAND, CA. 92548

ASMT: 455210048, APN: 455210048 DENNIS HALE P O BOX 113 HOMELAND CA 92548

ASMT: 455210051, APN: 455210051 DARLENE SORENSEN, ETAL 24206 HODGES LN HOMELAND, CA. 92548 ASMT: 455210052, APN: 455210052

GENEVIEVE HERNANDEZ 24090 JUNIPER HILLS RD HOMELAND, CA. 92548 ASMT: 455230003, APN: 455230003 FRANCISCO MENDOZA 24811 QUAIL RUN RD HOMELAND, CA. 92548

ASMT: 455210053, APN: 455210053 MARGARITO VELAZQUEZ, ETAL 24070 JUNIPER HILLS DR HOMELAND, CA. 92548 ASMT: 455230004, APN: 455230004 FRANCISCO BARRON, ETAL C/O JOSE N BARRON 6425 DUCHESS DR RIVERSIDE CA 92509

ASMT: 455210054, APN: 455210054

TONI WORM, ETAL 24030 JUNIPER HILLS RD HOMELAND, CA. 92548 ASMT: 455230005, APN: 455230005 LAURA COX, ETAL 24731 QUAIL RUN RD HOMELAND, CA. 92548

ASMT: 455210056, APN: 455210056 CECILIA ARROYOS, ETAL 33127 INYO RD HOMELAND, CA. 92548 ASMT: 455230006, APN: 455230006 PABLO HERNANDEZ, ETAL 24690 MANZANITA RD HOMELAND, CA. 92548

ASMT: 455210057, APN: 455210057

MARY JENSEN 33181 INYO RD HOMELAND, CA. 92548 ASMT: 455230007, APN: 455230007 MARY YUTRONICH, ETAL 33230 YUCCA LN HOMELAND, CA. 92548

ASMT: 455210058, APN: 455210058 URBAN DEV OF WASH DC, ETAL C/O WELLS FARGO BANK 3476 STATEVIEW BLVD FORT MILL SC 29715 ASMT: 455230011, APN: 455230011 SHARON STEFFENSEN, ETAL P O BOX 87 HOMELAND CA 92548

ASMT: 455210059, APN: 455210059 MARIELA SANTILLAN, ETAL 28715 NUEVO VALLEY DR NUEVO CA 92567 ASMT: 455230012, APN: 455230012 GEORGINA SHUMWAY 24690 QUAIL RUN RD HOMELAND, CA. 92548 ASMT: 455230013, APN: 455230013

ALICIA GONZALEZ, ETAL 1251 N 3500 EAST RD CHATSWORTH IL 60921 ASMT: 455230021, APN: 455230021 JANET NOBLE 24850 QUAIL RUN RD HOMELAND, CA. 92548

ASMT: 455230014, APN: 455230014 YOLANDA RODRIGUEZ, ETAL 33343 RUBER LN HOMELAND, CA. 92548 ASMT: 455230022, APN: 455230022 MARGARET HARVEY, ETAL 33355 DEMIT RD HOMELAND, CA. 92548

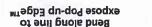
ASMT: 455230016, APN: 455230016 MILICA MEDIGOVICH, ETAL 4386 ARGOS DR SAN DIEGO CA 92116 ASMT: 455230023, APN: 455230023 GERALDINE GABY, ETAL 33425 DEMIT RD HOMELAND, CA. 92548

ASMT: 455230017, APN: 455230017 LAWRANCE GERMAIN 24800 QUAIL RUN RD HOMELAND, CA. 92548 ASMT: 455230024, APN: 455230024 DENNIS WEEKS 33495 DEMIT RD HOMELAND, CA. 92548

ASMT: 455230018, APN: 455230018 JANE SHENSKY, ETAL 33342 DEMIT RD HOMELAND, CA. 92548 ASMT: 455230029, APN: 455230029 ELOISE MYER C/O ELOISE E FINLEY 937 NW DONNA DR GRANTS PASS OR 97526

ASMT: 455230019, APN: 455230019 DONNA RAGSDALE, ETAL 33408 DEMIT RD HOMELAND, CA. 92548 ASMT: 455230031, APN: 455230031 JACOLYN VERMILLION, ETAL 24850 JUNIPER SPRINGS RD HOMELAND, CA. 92548

ASMT: 455230020, APN: 455230020 ALICIA POTHAKOS, ETAL 33480 DEMIT ST HOMELAND, CA. 92548 ASMT: 455230038, APN: 455230038 JENNIFER KEIL, ETAL P O BOX 527 HOMELAND CA 92548



ASMT: 455230039, APN: 455230039 ARANDA SPURLOCK, ETAL 45521 STATE HWY 74 NO 73 HEMET CA 92544

ASMT: 455230041, APN: 455230041 JOSE ROMERO 33120 DAGMAR LN HOMELAND, CA. 92548

ASMT: 455230043, APN: 455230043 ROSANNA NORTON 24860 MANZANITA RD HOMELAND, CA. 92548

ASMT: 455240003, APN: 455240003 VICTOR VAZQUEZ 33455 DAGMAR LN HOMELAND CA 92548

ASMT: 455250001, APN: 455250001 AGUEDA RUIZ, ETAL 4614 W 169TH ST LAWNDALE CA 90260

ASMT: 455250005, APN: 455250005 VIRGINIA KUHLMANN P O BOX 1147 SAN JUAN CAPISTRANO CA 92693

ASMT: 455250006, APN: 455250006 ROBYN RYAN 2344 PALMDALE CIR HEMET CA 92545 ASMT: 455260001, APN: 455260001 TERESA ROJAS, ETAL 5890 MAVERICK LN RIVERSIDE CA 92509

ASMT: 455260003, APN: 455260003 MARIA VELAZQUEZ, ETAL 4044 VIA BARCELONA HEMET CA 92545

ASMT: 455260004, APN: 455260004 BOLDER TECK CONST P O BOX 9 HOMELAND CA 92548

ASMT: 455270001, APN: 455270001 BANG TIET, ETAL 2627 CAMINO DEL SOL FULLERTON CA 92833

ASMT: 455270003, APN: 455270003 DAVID MILLS 33710 EL CENTRO AVE HEMET CA 92545

ASMT: 455270004, APN: 455270004 JANET WEDGE P O BOX 313 SUN CITY CA 92586

ASMT: 455280005, APN: 455280005 PHONIX TRUST 177 WEBSTER ST NO 268 MONTEREY CA 93940 ASMT: 455280006, APN: 455280006 BRETT ATTEE C/O TECHCISION 7351 E 29TH AVE NO 300

DENVER CO 80238

ASMT: 455280007, APN: 455280007 LAURA STANSELL 2400 GULLEY RD HOMEDALE ID 83628

ASMT: 455291017, APN: 455291017 CONSTANCE J LIVING TRUST, ETAL 24400 LOS RANCHERIAS RD HEMET CA 92545

ASMT: 455291018, APN: 455291018 JEFFREY GRISMER, ETAL 1602 VIA CANCION SAN MARCOS CA 92069

ASMT: 455291019, APN: 455291019 MARLENE HOWARD, ETAL P O BOX 1029 SAN JACINTO CA 92582

ASMT: 455291020, APN: 455291020 KENNETH IVERS 24210 THREE SPRINGS RD HEMET CA 92545

ASMT: 455291021, APN: 455291021 CAROLE CHAFFEE 24370 THREE SPRINGS RD HEMET CA 92545

ASMT: 455291023, APN: 455291023 AMPELIA DELGADO 18444 MARYGOLD AVE BLOOMINGTON CA 92316

ASMT: 455291024, APN: 455291024 LOIS HILD, ETAL 24310 THREE SPRINGS RD HEMET CA 92545

ASMT: 455291025, APN: 455291025 JEFFERY GRISMER 24291 THREE SPRINGS RD HEMET CA 92545

ASMT: 455340002, APN: 455340002 SALLY WARREN, ETAL P O BOX 728 RIALTO CA 92377

ASMT: 455340003, APN: 455340003 JOHN DALEY 35525 PONY TRAIL RD HEMET, CA. 92545

ASMT: 455340004, APN: 455340004 VERNETTA ANDEEL 24160 TRAIL WOOD RD HEMET CA 92545

ASMT: 455340005, APN: 455340005 VERNETTA ANDEEL 24160 TRAILWOOD RD HEMET, CA. 92545

ASMT: 455340006, APN: 455340006 **VERNETTA ANDEEL** 24160 TRAIL WOOD DR HEMET CA 92545

ASMT: 455340008, APN: 455340008 BONNY HOLT, ETAL 24155 MAZE STONE CT

HEMET, CA. 92545

ASMT: 455340009, APN: 455340009 CHRISTOPHER HOWERTON 24235 MAZE STONE CT HEMET, CA. 92545

ASMT: 455340010, APN: 455340010 CAROL LINDNER, ETAL 24230 MAZE STONE CT HEMET, CA. 92545

ASMT: 455340011, APN: 455340011 ROZANN ZAHARI, ETAL 24150 MAZE STONE CT HEMET, CA. 92545

ASMT: 455340012, APN: 455340012 LINDA PEARSON, ETAL 130 S SAN JACINTO ST HEMET CA 92543

ASMT: 455360001, APN: 455360001 EASTERN MUNICIPAL WATER DIST P O BOX 8300 PERRIS CA 92572

ASMT: 455360002, APN: 455360002 REAL ESTATE MANAGEMENT **502 N DIVISION ST** CARSON CITY NV 89703

ASMT: 455360052, APN: 455360052 BELMONTE SEVILLE COMMUNITY ASSN 12235 EL CAMINO REAL 100 SAN DIEGO CA 92130

ASMT: 455360084, APN: 455360084 K HOVNANIANS FOUR SEASONS HEMET COM 1500 S HAVEN AVE STE 100 ONTARIO CA 91761

ASMT: 455360085, APN: 455360085 K HOVNANIANS FOUR SEASONS HEMET COM 237 FOUR SEASONS BLV HEMET CA 92545

ASMT: 455370009, APN: 455370009 THOMAS THREE PROP 24665 CHALONE DR MURRIETA CA 92562

ASMT: 455380001, APN: 455380001 ARLENE WOZNIAK 32090 BLAZING STAR WINCHESTER CA 92596

ASMT: 455380002, APN: 455380002 LUZ FERNANDEZ, ETAL 30221 CHEVELEY PARK ST MENIFEE CA 92584

ASMT: 455380006, APN: 455380006 KAREN BRAUN, ETAL 120 ESTANCIA WAY HEMET, CA. 92545

ASMT: 455380007, APN: 455380007 MARIA CORTEZ, ETAL 128 ESTANCIA WAY HEMET, CA. 92545

ASMT: 455380008, APN: 455380008 LORINA CONTRERAS, ETAL 130 ESTANCIA WAY HEMET, CA. 92545

ASMT: 455380009, APN: 455380009 JOEANNA HENDERSHOT 136 ESTANCIA WAY HEMET, CA. 92545

ASMT: 455380010, APN: 455380010 HARVEY WATTS 138 ESTANCIA WAY HEMET, CA. 92545

ASMT: 455380011, APN: 455380011 ANA SANDOVAL, ETAL 146 ESTANCIA WAY HEMET, CA. 92545

ASMT: 455380012, APN: 455380012 ARACELI BOATMAN, ETAL 148 ESTANCIA WAY HEMET, CA. 92545

ASMT: 455380013, APN: 455380013 MARSHA RODRIGUEZ, ETAL 8406 MIRA LOMA AVE HEMET, CA. 92545

ASMT: 455380014, APN: 455380014 DARLENE COHEN 8426 MIRA LOMA AVE HEMET, CA. 92545

ASMT: 455380015, APN: 455380015 BEVERLY SMITH, ETAL 928 RASHFORD DR PLACENTIA CA 92870

ASMT: 455380017, APN: 455380017 ERICA DOMINGUEZ, ETAL 153 ESTANCIA WAY HEMET, CA. 92545

ASMT: 455380018, APN: 455380018 MARIA SERRANO BAEZ 151 ESTANCIA WAY HEMET, CA. 92545

ASMT: 455380019, APN: 455380019 **ELLEN PERDOMO** 149 ESTANCIA WAY HEMET, CA. 92545

ASMT: 455380020, APN: 455380020 FRANCISCO MARTINEZ, ETAL C/O FRANCISCO MARTINEZ 147 ESTANCIA WAY HEMET, CA. 92545

ASMT: 455380021, APN: 455380021 ALICE NICHOLS 6886 INDIAN COVE RD TWENTYNINE PALMS CA 92277

ASMT: 455380022, APN: 455380022 TAI WONG 137 ESTANCIA WAY HEMET, CA. 92545

ASMT: 455380023, APN: 455380023 KB HOME COASTAL INC 36310 INLAND VALLEY DR WILDOMAR CA 92595

ASMT: 455380024, APN: 455380024 FEDERICO RAMIREZ 147 TOLUCA CT HEMET, CA. 92545

ASMT: 455380025, APN: 455380025 MINAXIBEN PATEL, ETAL 145 TOLUCA CT HEMET, CA. 92545

ASMT: 455380026, APN: 455380026 VYACHESLAV ABRAMOVICH 141 TOLUCA CT HEMET, CA. 92545

ASMT: 455380027, APN: 455380027 WILLIAM SCHUSTER 125 HIDDEN MEADOW JACKSON MO 63755 ASMT: 455380028, APN: 455380028 SUE LAYVAS, ETAL 133 TOLUCA CT HEMET, CA. 92545

ASMT: 455380029, APN: 455380029 TITANIA RYAN, ETAL 125 TOLUCA CT HEMET, CA. 92545

ASMT: 455380030, APN: 455380030 KATHLEEN BALL, ETAL 123 TOLUCA CT HEMET, CA. 92545

ASMT: 455380033, APN: 455380033 JENNIFER GOFF 120 TOLUCA CT HEMET CA 92545

ASMT: 455380034, APN: 455380034 PINES, ETAL C/O WILLIAM RASH 2500 GARRETSON AVE CORONA CA 92882

ASMT: 455380035, APN: 455380035 MARK PICKERING 130 TOLUCA CT HEMET, CA. 92545

ASMT: 455380036, APN: 455380036 MARY ARMSTRONG, ETAL 132 TOLUCA CT HEMET, CA. 92545





ASMT: 455380037, APN: 455380037

**ROLANDO GONZALEZ** 138 TOLUCA CT HEMET, CA. 92545

ASMT: 455380044, APN: 455380044

MAJDI RAHMAN 139 SALINAS CT HEMET, CA. 92545

ASMT: 455380038, APN: 455380038

**DEEPIKA JAGTIANI** 140 TOLUCA CT HEMET, CA. 92545

ASMT: 455380045, APN: 455380045

MELISSA SANDLER, ETAL C/O DBIC JILL WAGONER 100 RAPP LN

NAPA CA 94558

ASMT: 455380039, APN: 455380039

FRANSISCO AMEZQUITA 146 TOLUCA CT HEMET, CA. 92545

ASMT: 455380046, APN: 455380046

SUZANNE BELL 129 SALINAS CT HEMET, CA. 92545

ASMT: 455380040, APN: 455380040

SHERI DONATHAN, ETAL 28812 CHATHAM LN TEMECULA CA 92591

ASMT: 455380047, APN: 455380047

MARTHA PEREZ, ETAL 123 SALINAS CT HEMET, CA. 92545

ASMT: 455380041, APN: 455380041

CAH 2014 1 BORROWER 9305 E VIA DE VENTURA 201 SCOTTSDALE AZ 85258

ASMT: 455380048, APN: 455380048

JASON MARSHALL 121 SALINAS CT HEMET, CA. 92545

ASMT: 455380042, APN: 455380042

**XUAN NGUYEN** 147 SALINAS CT HEMET, CA. 92545 ASMT: 455380051, APN: 455380051

MICHAEL RIGGLE 120 SALINAS CT HEMET, CA. 92545

ASMT: 455380043, APN: 455380043

DARREN MARTIN 141 SALINAS CT HEMET, CA. 92545 ASMT: 455380052, APN: 455380052

MEGAN FIERRO, ETAL 122 SALINAS CT HEMET, CA. 92545



ASMT: 455380054, APN: 455380054 JASMINNE BECERRA C/O GILBERT BECERRA 32031 FERN ST WINCHESTER CA 92596

ASMT: 455380055, APN: 455380055 AMBER ORTIZ, ETAL 138 SALINAS CT HEMET, CA. 92545

ASMT: 455380058, APN: 455380058 JACINDA TALTON 148 SALINAS CT HEMET, CA. 92545

ASMT: 455380059, APN: 455380059 CHARLES HOOPER 149 ATLANTE CT HEMET, CA. 92545

ASMT: 455380060, APN: 455380060 JASON HONG 147 ATLANTE CT HEMET, CA. 92545

ASMT: 455380061, APN: 455380061 APRIL STEPHENS, ETAL 139 ATLANTE CT HEMET, CA. 92545

ASMT: 455380063, APN: 455380063 SILVIA BATTLE 13346 ROWEN CT CORONA CA 92880 ASMT: 455380064, APN: 455380064 TOYOMI SHIGAKI, ETAL C/O TOYOMI SHIGAKI 4502 CHARLEVILLE CIR IRVINE CA 92604

ASMT: 455380065, APN: 455380065 EVELIA BAMBO, ETAL 123 ATLANTE CT HEMET, CA. 92545

ASMT: 455380066, APN: 455380066 CLIFTON SULLIVAN 3450 OLGA AVE SAN DIEGO CA 92133

ASMT: 455380068, APN: 455380068 CHARLES HORTON 118 ATLANTE CT HEMET, CA. 92545

ASMT: 455380069, APN: 455380069 NOE GONZALEZ 120 ATLANTE CT HEMET, CA. 92545

ASMT: 455380070, APN: 455380070 MICHAEL LEWIS 126 ATLANTE CT HEMET, CA. 92545

ASMT: 455380071, APN: 455380071 ISAAC PIERCY, ETAL C/O ISAAC PIERCY 128 ATLANTE CT HEMET, CA. 92545