SUBMITTAL TO THE BOARD OF SUPERVISORS COUNTY OF RIVERSIDE, STATE OF CALIFORNIA



ITEM: 3.22 (ID#20359) MEETING DATE: Tuesday, January 31, 2023

FROM: TLMA-TRANSPORTATION:

SUBJECT: TRANSPORTATION AND LAND MANAGEMENT AGENCY/TRANSPORTATION: Adoption of Resolution No. 2023-005 Vacation of Utility Reservation per Resolution No. 2020-006, Recorded April 16, 2020, as Instrument No. 0168208, in the Mead Valley area, Not a project under CEQA or CEQA Exempt pursuant to State CEQA Guidelines sections 15060(c) and 15061(b)(3), District 1. [Applicant Fees 100%]

RECOMMENDED MOTION: That the Board of Supervisors:

- 1. Find that Vacation of Utility Reservation per Resolution No. 2023-005, recorded April 16, 2020, as Instrument No. 0168208, is not a project under the California Environmental Quality Act (CEQA) or is exempt from CEQA pursuant to State CEQA Guidelines sections 15060 (c), and 15061 (b)(3);
- 2. Adopt Resolution 2023-005 Vacation of Utility Reservation per Resolution No. 2020-006, Recorded April 16, 2020 as Instrument No. 0168208, in the Mead Valley area;
- 3. Direct the Clerk of the Board to deliver the Notice of Exemption to the Office of the County Clerk for filing within five (5) working days of this Board hearing; and
- 4. Authorize the Chair of the Board to cause a certified copy of this resolution to be recorded in the office of the Recorder of the County of Riverside, California.

ACTION:Policy

1/13/2023

On motion of Supervisor Washington, seconded by Supervisor Gutierrez and duly carried by unanimous vote, IT WAS ORDERED that the above matter is approved as recommended.

MINUTES OF THE BOARD OF SUPERVISORS

Ayes: Jeffries, Spiegel, Washington, Perez and Gutierrez

ector of Transportation

Nays: None Absent: None

Date: January 31, 2023 xc: Transp., Recorder

Kimberly Rector

Bv: ///////

Deputy

SUBMITTAL TO THE BOARD OF SUPERVISORS COUNTY OF RIVERSIDE, STATE OF CALIFORNIA

FINANCIAL DATA	Current Fiscal	rear:	Next Fiscal Yea	ar:	Total Cost	:	Ongoing C	ost
COST	\$	0	\$	0	\$	0	\$	0
NET COUNTY COST	\$	0	\$	0	\$	0	\$	0
SOURCE OF FUNDS: Applicant Fees 100% No General Fund will be					Budget Adjustment: N/A			
used.						scal Yea	r: 2022/20)23

C.E.O. RECOMMENDATION: Approve

BACKGROUND:

Resolution No. 2020-006, Recorded April 16, 2020, as Instrument No. 0168208, vacated the public road easement, but reserved from the vacation an easement for any public utilities and public service facilities, together to maintain, operate, replace, remove, or renew such facilities, pursuant to Section 8340 of the Streets and Highways Code. Utility easements are often reserved as a part of the vacation process. A vacation of the reserved utility easement is sometimes necessary to further "unencumber" the area. The applicant for Plot Plan requesting the vacation of the utility easement reservation to facilitate the development of their property in the Mead Valley area.

The applicant proposes to construct three (3) warehouse/distribution/manufacturing facilities totaling approximately 1,185,000 square feet. The applicant owns all property affected by this vacation. The area surrounding the utility reservation area has not been improved and is not County Maintained. The vacation of the utility reservation will not eliminate access to any parcels. The applicant has provided Vacation/Abandonment Approval letter from the local utility companies. The Transportation Department has reviewed this vacation and has no objections.

As stated in detail in the attached Notice of Exemption, the vacation is not a project under the California Environmental Quality Act (CEQA) or is exempt from CEQA, pursuant to State CEQA Guidelines sections 15060(c) and 15061(b)(3) of the State CEQA Guidelines. The vacation will not result in any specific or general exceptions to the use of the categorical exemption and will not cause any direct or indirect physical environmental impacts.

County Counsel has approved resolution Number 2023-005 as to form.

Impact on Residents and Businesses

The vacation of the utility reservation will not impact residents or businesses.

Additional Fiscal Information

All fees are paid by the applicant. There is no General Fund obligation.

SUBMITTAL TO THE BOARD OF SUPERVISORS COUNTY OF RIVERSIDE, STATE OF CALIFORNIA

ATTACHMENTS:

Resolution No. 2023-005
Resolution Exhibits "A" & "B" (Legal Description and Plat)
Attachment "A" (Vicinity Map)
Notice of Exemption
Authorization to Bill

Jason Farin, Principal Management Analyst

1/23/2023

Aaron Gettis, Deputy County Sounsel

1/18/2023

PLEASE COMPLETE THIS INFORMATION

RECORDING REQUESTED BY:

KIMBERLY R. RECTOR, CLERK OF THE BOARD RIVERSIDE CO. CLERK OF THE BOARD 4080 LEMON STREET, 1ST FLOOR CAC P O BOX 1147 - RIVERSIDE, CA 92502

MAIL STOP # 1010

AND WHEN RECORDED MAIL TO:

RETURN TO:

STOP #1010

RIVERSIDE COUNTY CLERK OF THE BOARD P. O. BOX 1147 - RIVERSIDE, CA 92502

2023-0030160

02/01/2023 10:17 AM Fee: \$ 0.00

Page 1 of 13

Recorded in Official Records County of Riverside Peter Aldana

Assessor-County Clerk-Recorder



THIS SPACE FOR RECORDERS USE ONLY

3036

RESOLUTION NO. 2023-005

VACATION OF THE "PUBLIC UTILITY AND PUBLIC SERVICE FACILITY EASEMENT, AS "EXCEPTED AND RESERVED" BY RESOLUTION NO. 2020-006, RECORDED APRIL 16, 2020, AS INSTRUMENT NO. 0168208 IN THE MEAD **VALLEY AREA**

(ABS22008)

(FIRST SUPERVISORIAL DISTRICTS)

(TRANSPORTATION AND LAND MANAGEMENT AGENCY-TRANSPORTATION ~ Item 3.22 of 01/31/2023)

BOARD OF SUPERVISORS

COUNTY OF RIVERSIDE

3

2

4

5

6

7

8

9 10

11

12 13

14

15 16

17

18 19

20

21 22

23

24 25

26

27 28

RESOLUTION NO. 2023-005

VACATION OF THE "PUBLIC UTILITY AND PUBLIC SERVICE FACILITY EASEMENT, AS "EXCEPTED AND RESERVED" BY RESOLUTION NO. 2020-006, RECORDED APRIL 16, 2020, AS INSTRUMENT NO. 0168208 IN THE MEAD VALLEY AREA

(ABS22008)

(First Supervisorial District)

WHEREAS, the hereinafter-described "public utility and public service facility easement" created when Vacating Palatium Circle and a Portion of Messenia Lane by "exception and reservation" pursuant to Resolution No. 2020-006, Recorded April 16, 2020, as Instrument No. 0168208 records of the Recorder of Riverside County, California, and

WHEREAS, the hereinafter-described "public utility and public service facility" easement is excess, and is not required for public street or highway purposes, and;

WHEREAS, applicable procedures pertaining to vacations were followed pursuant to the County's adopted "Resolutions for Fixing Procedures to Vacate and Accept County Highways and Property Offered for Dedication," now, therefore;

BE IT RESOLVED, DETERMINED AND ORDERED by the Board of Supervisors of the County of Riverside, State of California, in regular session assembled on _, 2023, as follows:

Page 1 of 3

2 1. The vacation of the hereinafter described "public utility and public service 3 facility" reservation easement is categorically exempt from CEQA pursuant 4 to Section 15060(c) and Section 15061(b)(3) of the State CEQA Guidelines. 5 6 2. Pursuant to Division 9, Part 3, Chapter 4, Section 8333(c) of the Streets and 7 Highways Code, the hereinafter-described "public utility and public service 8 facility" easement is determined to be excess by the easement holders, and 9 there are no other public facilities located within the easement, and is 10 hereby summarily vacated. 11 12 SEE LEGAL DESCRIPTION AND PLAT ATTACHED HERETO 13 AS EXHIBITS "A" & "B" AND MADE A PART HEREOF. 14 15 3. Pursuant to Division 9, Part 3, Chapter 4, Section 8335 (b)(5) of the Streets 16 and Highway Code, all entities having any right, title, or interest in the 17 described "public utility and public service facility" easement have been 18 notified of this action. 19 20 4. From and after the date this resolution is recorded the hereinafter-described 21 "public utility and public service facility" easement no longer constitutes an 22 easement for public utilities and public service facilities. 23 24 BE IT FURTHER RESOLVED, DETERMINED AND ORDERED that the Clerk of 25 the Board is directed to file with the Office of the County Clerk the Notice of Exemption 26 within five (5) working days of the Board hearing date. 27 28

RESOLUTION NO. 2023-005

1

PETER ALDANA COUNTY OF RIVERSIDE ASSESSOR-COUNTY CLERK-RECORDER

Recorder P.O. Box 751 Riverside, CA 92502-0751 (951) 486-7000

www.riversideacr.com

CERTIFICATION

Pursuant to the provisions of Government Code 27361.7, I certify under the penalty of perjury that the following is a true copy of illegible wording found in the attached document:

(Print or type the page number(s) and wording below):

CLARIFICATION FOR SEAL for the Riverside County Board of Supervisors (EMBOSSED ON DOCUMENT)



Date:	1/31/2023	
Signature:	Brune Smitt	

Print Name: Breanna Smith, Board Assistant

ACR 601P-AS4RE0 (Rev. 09/2005)

EXHIBIT 'A' LEGAL DESCRIPTION "PUBLIC UTILITY AND PUBLIC SERVICE FACILITY" EASEMENT - VACATION

BEING AN EASEMENT OVER ALL OF FORMER LOTS "I" AND "J" OF PARCEL MAP No. 24110 IN THE UNINCORPORATED TERRITORY OF THE COUNTY OF RIVERSIDE, STATE OF CALIFORNIA, RECORDED IN BOOK 165, PAGES 11 THROUGH 18 INCLUSIVE OF PARCEL MAPS, AS "EXCEPTED AND RESERVED" BY RESOLUTION No. 2020-006, GENERAL VACATION AND TERMINATION OF MAINTENANCE OF PALATIUM CIRCLE AND A PORTION OF MESSENIA LANE, IN THE MEAD VALLEY AREA, RECORDED APRIL 16, 2020 AS INSTRUMENT No. 2020-0168208, IN THE OFFICE OF THE COUNTY RECORDER OF SAID COUNTY, LYING WITHIN SECTION 12, TOWNSHIP 4 SOUTH, RANGE 4 WEST, S.B.M.

LAND

CARLOS UREÑA

NO. 8234

OF CALL

SAID PARCEL CONSISTS OF 5.70 ACRES, MORE OR LESS.

SHOWN ON EXHIBIT "B" ATTACHED HERETO AND MADE A PART HEREOF.

CARLOS URENA EXP. 12/31/2023

THIS DOCUMENT REVIEWED BY

RIVERSIDE COUNTY SURVEYOR.

EXHIBIT 'B' SHEET 1 OF 7 SECTION 12, TOWNSHIP 4 SOUTH, SCALE: 1" = 400' RANGE 4 WEST, S.B.M. PLAT 'PUBLIC UTILITY & PUBLIC SERVICE FACILITY' EASEMENT-VACATION INDEX SHEET PERRY ST. STREET MARTIN MARTIN ST. ÀRVI 19* 18* 12* 13* VICINITY MAP NOT TO SCALE PAR 3+ PAR 4 SHEET LEGEND - EASEMENT VACATION AREA - - OLD PM 165/11-18 PARCELS - CURRENT LLA PARCELS * - INDICATES FORMER PARCEL 8* NUMBER PER PM 165/11-18. + - INDICATES LLA PARCEL NUMBER PER INST. No. 2021-136130, O.R. $\sim -$ INDICATES LLA PARCEL LETTER PER INST. No. 2021–0478196, O.R. (00.00') - INDICATES RECORD DATA PER LAND PM 165/11-18 AND RES. No. 2020-006. CARLOS THIS DOCUMENT REVIEWED BY RIVERSIDE COUNTY SURVEYOR. BY: Juno Huy 4 Ray DATE: 12/15/2022

12/12/2022

EXP. 12-31-23

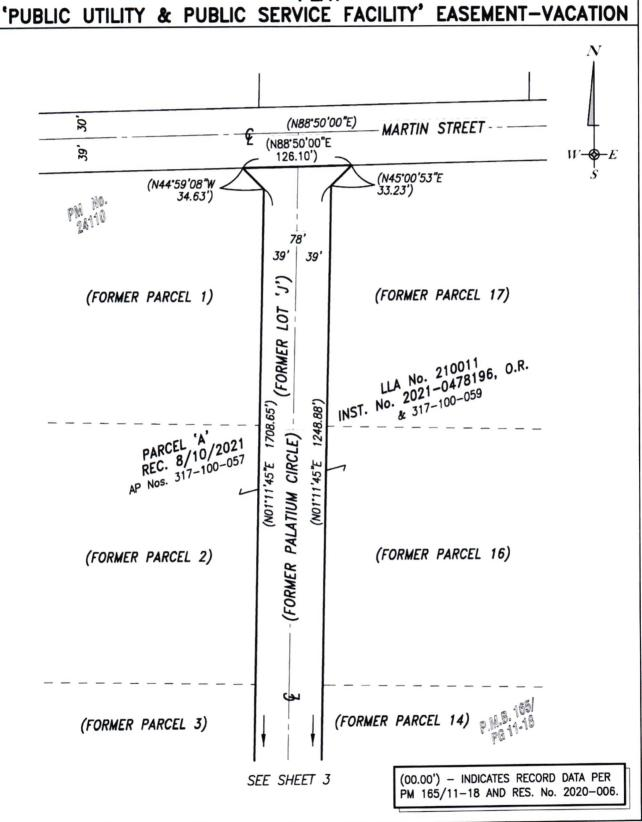
LS 8234

CARLOS URENA

SECTION 12, TOWNSHIP 4 SOUTH, RANGE 4 WEST, S.B.M.

EXHIBIT 'B' **PLAT**

SHEET 2 OF 7 SCALE: 1" = 100'



SECTION 12, TOWNSHIP 4 SOUTH, RANGE 4 WEST, S.B.M.

PLAT

SHEET 3 OF 7
SCALE: 1" = 100'

PUBLIC UTILITY & PUBLIC SERVICE FACILITY' EASEMENT—VACATION SECTION 12, TOWNSHIP 4 SOUTH, RANGE 4 WEST, S.B.M. SEE SHEET 2 78 (FORMER PARCEL 14) 39' 39' (FORMER PARCEL 3) (FORMER LOT (NO111145"E 1708.65") TLLA No. 210011 1NST. No. 2021-0478196, O.R. 8 317-100-059 (NO1'11'45"E (FORMER PALATIUM CIRCLE) (FORMER PARCEL 4) REC. 8/10/2021 REC. 8/10/2021 AP Nos. 317-100-057 (FORMER PARCEL 15) (N45'24'08"W 34.87') (FORMER PARCEL 5) SEE SHEET 39, 39, SEE SHEET 4 (00.00') - INDICATES RECORD DATA PER

PM 165/11-18 AND RES. No. 2020-006.

SECTION 12, TOWNSHIP 4 SOUTH, RANGE 4 WEST, S.B.M.

EXHIBIT 'B' PLAT

SHEET 4 OF 7 SCALE: 1" = 100'

'PUBLIC UTILITY & PUBLIC SERVICE FACILITY' EASEMENT-VACATION

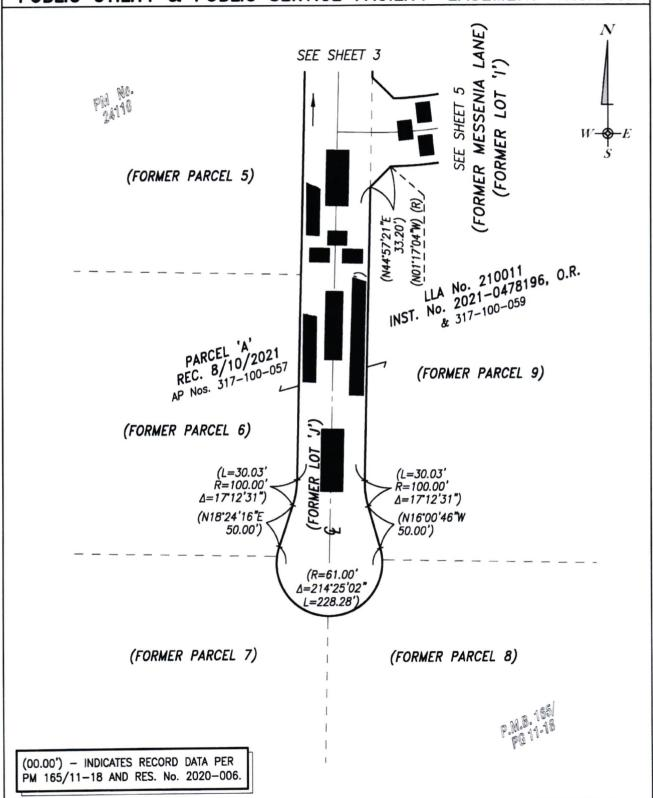


EXHIBIT 'B' SHEET 5 OF 7 SCALE: 1" = 100' SECTION 12, TOWNSHIP 4 SOUTH, RANGE 4 WEST, S.B.M. **PLAT** 'PUBLIC UTILITY & PUBLIC SERVICE FACILITY' EASEMENT-VACATION (00.00') - INDICATES RECORD DATA PER PM 165/11-18 AND RES. No. 2020-006. PM No. 24110 (FORMER PARCEL 14) SHEET SEE REC. 8/10/2021 REC. 8/10/2021 AP Nos. 317-100-057 & 317-100-059 (FORMER PARCEL 15) <u>ک</u>ے, ٠ وي Besi 28 45 LANE (FORMER (FORMER PALATIUM CIRCLE) PÀRCEL 11) SEE SHEET 3 MESSENIA R=461.00 -(FORMER (L=494.66' FORMER LOT (L=585.09) (FORMER PARCEL 10) LLA No. 210011 1NST. No. 2021-0478196, O.R. (NO1.17.04 W)(K) (N44°57'21"E 33.20") SEE SHEET 4 (FORMER PARCEL 9) (FORMER PALATIUM CIRCLE) WO# 100-90

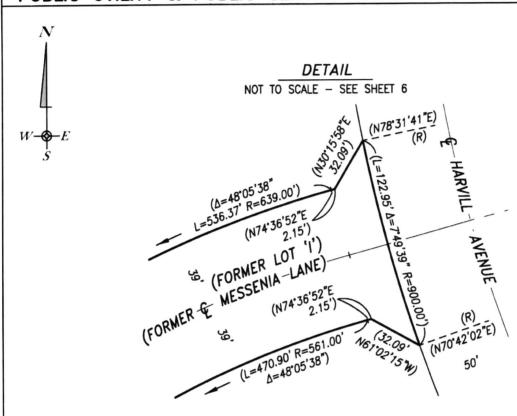
EXHIBIT "B" SHEET 6 OF 7 SCALE: 1" = 100' SECTION 12, TOWNSHIP 4 SOUTH, RANGE 4 WEST, S.B.M. **PLAT** 'PUBLIC UTILITY & PUBLIC SERVICE FACILITY' EASEMENT-VACATION 50' 50' (FORMER PARCEL 12) PM NO. 24110 PARCEL 'B' NEU. 8/10/2021 SEE AP No. 317-100-060 ON SI AP No. 210011 LLA No. 2021-0478196, O.R. INST. No. 2021-0478196 SEE DETAIL ON SHEET 7 (FORMER Δ=48'05'38") PARCEL 13) ** (FORMER (L. # 10.90) EN R. # 2561.00) REC. 8/10/2021 REC. 8/10/2021 AP Nos. 317-100-057 & 317-100-059 LLA No. 200014 REC. 3/2/2021 (FORMER PARCEL 2 AP No. 317-100-054 PARCEL 14) FORMER LOT !! PARCEL 11) (FORMER PARCEL 3 AP No. 317-100-055 PARCEL 4 LLA No. 210011 INST. No. 2021-0478196, O.R. AP No. 317-100-056 5 SHEET INST. No. 2021-0136130, O.R.

SECTION 12, TOWNSHIP 4 SOUTH, RANGE 4 WEST, S.B.M.

EXHIBIT "B" PLAT

SHEET 7 OF 7 NOT TO SCALE

'PUBLIC UTILITY & PUBLIC SERVICE FACILITY' EASEMENT-VACATION



FILING REQUESTED BY AND WHEN FILED RETURN TO: STOP NO. 1080 RIVERSIDE COUNTY SURVEYOR'S OFFICE 4080 LEMON STREET, 8TH FLOOR RIVERSIDE, CA 92501

FILED/POSTED

County of Riverside Peter Aldana Assessor-County Clerk-Recorder E-202300119 01/31/2023 02:27 PM Fee: \$ 50.00 Page 1 of 3



NOTICE OF EXEMPTION

Project Name: Resolution No. 2023-005, Vacation of a "Public Utility and Public Service Facility Easement" as "excepted and reserved" by Resolution No. 2020-006, Recorded April 16, 2020, as Instrument No. 0168208, in the Mead Valley area.

Project Number: ABS22008, SU14

Project Location— See Exhibits "A" & "B"

Description of Project: Resolution No. 2023-005, Vacation of a "Public Utility and Public Service Facility Easement" as "excepted and reserved" by Resolution No. 2020-006, Recorded April 16, 2020, as Instrument No. 0168208, in the Mead Valley area.

Name of Public Agency Approving Project: Riverside County Transportation Department, Survey Division, County of Riverside.

Name of Person or Agency Carrying Out Project: David L. McMillan, Riverside County Transportation Department, Survey Division, County of Riverside.

Exempt Status: California Environmental Quality Act (CEQA) Guidelines, Section 15061(b)(3), General Rule "Common Sense" Exemption. Not a "project" as defined under State CEQA Guidelines, Section 15060(c).

Reasons Why Project is Exempt: The vacation of the reserved public utility and public service facility easement has been determined to not be a "project" as defined under State CEQA Guidelines section 15060(c). However, even if it was determined to be a project under CEQA for analysis purposes, the project is exempt from the provisions of CEQA specifically by the State CEQA Guidelines as identified below. The reserved public utility and public service facility easement will not result in any specific or general exceptions to the use of the categorical exemption as detailed under State CEQA Guidelines Section 15300.2. The project will not cause any impacts to scenic resources, historic resources, or unique sensitive environments. Further, no unusual circumstances or potential cumulative impacts would occur that may reasonably create an environmental impact. The vacation of the reserved public utility and public service facility easement will not have an effect on the environment; thus, the County has deemed this does not meet the definition of a "project" under CEQA and no environmental impacts are anticipated to occur.

Section 15061(b)(3) - General Rule "Common Sense" Exemption. With certainty, there is no possibility that the proposed project may have a significant effect on the environment. Vacating the reserved public utility and public service facility easement

- will not require any construction activities, change the use or intensity of the existing site to create a physical environmental impact, and would not lead to any direct or reasonably foreseeable indirect physical environmental impacts. Therefore, in no way would vacating the reserved public utility and public service facility easement have the potential to cause a significant environmental impact and the vacation is exempt from further CEQA analysis.
- Section 15060(c) for purposes of analysis under CEQA, Vacating the reserved public
 utility and public service facility easement is not a "project" under CEQA pursuant to
 Section 15060(c). An action by a public agency is only a "project" subject to CEQA if the
 action might result in a physical change in the environment. Based upon a review of the
 whole action undertaken, supported, or authorized by the County, in no way will
 Vacating the reserved public and public service utility easement increase the use of the
 site, result in increased development or construction impacts, or lead to any direct,
 indirect, or cumulative physical environmental impacts.

Based upon the identified exemptions above, the County of Riverside hereby concludes that no physical environmental impacts are anticipated to occur and the project as proposed is exempt under CEQA. No further environmental analysis is warranted.

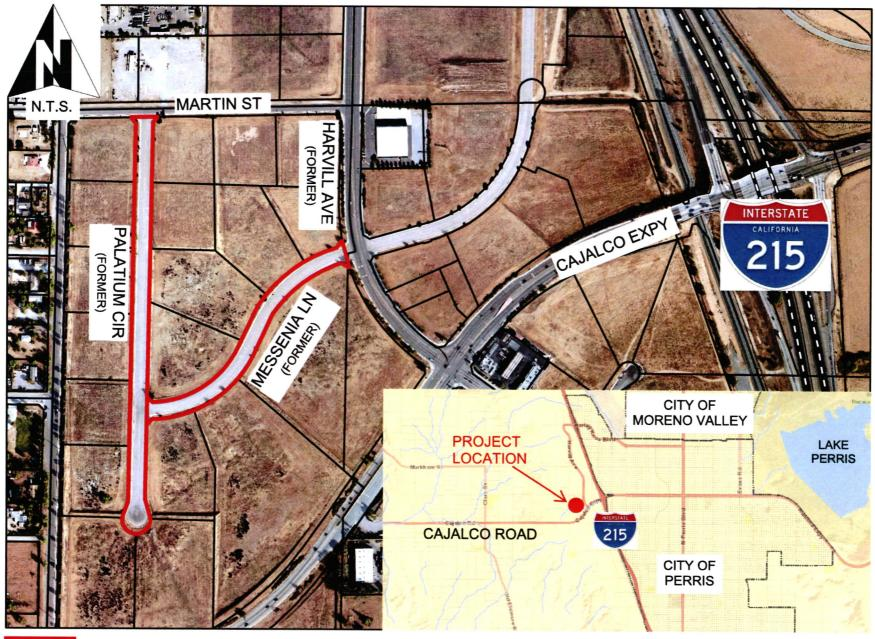
Signed:	Date:	10/13/2022	
_			_

David L. McMillan, Riverside County Surveyor

Accounting String: ZABS22008, Task Code: SU14

ATTACHMENT "A"

VACATION OF UTILITY RESERVATION PER RESOLUTION NO. 2020-006, RECORDED APRIL 16, 2020, AS INSTRUMENT NO. 0168208



INDICATES AREAS TO BE VACATED